


Marriner S. Eccles Building, 1937

AGENDA

- I. PROJECT GOALS
- 2. URBAN CONTEXT
- 3. HISTORY
- 4. EXISTING CONDITIONS
- 5. MASSING STUDIES & DIAGRAMS
- 6. PROPOSED DESIGN
 - PERSPECTIVES & ELEVATIONS
 - FLOOR PLANS
 - SECTIONS
 - LANDSCAPE DESIGN



Marriner S. Eccles Building, 1937

PROGRAM GOALS

- MODERNIZE THE ECCLES AND THE PUBLIC HEALTH BUILDINGS (NOW FRB-EAST)
- CONSOLIDATE 1,750 STAFF ON-SITE AND REDUCE OFF-SITE LEASES
- IMPROVE COLLABORATION AND COMMUNICATION
- PROVIDE A MODERN, EFFICIENT WORKSPACE
- SUPPORT HEALTH & WELLNESS INITIATIVES
- FACILITATE STAFF RETENTION & RECRUITMENT
- EXPAND THE BOARD'S GOAL OF TRANSPARENCY & OPENNESS
- MAKE THE BUILDINGS MORE ENERGY EFFICIENT AND SUSTAINABLE



FRB-East, 1933

DESIGN GOALS

- SEAMLESSLY INTEGRATE INTO THE URBAN CONTEXT
- RESPECT THE HISTORIC CHARACTER
- CREATE SENSITIVE ADDITIONS WHOSE VIRTUES ARE:

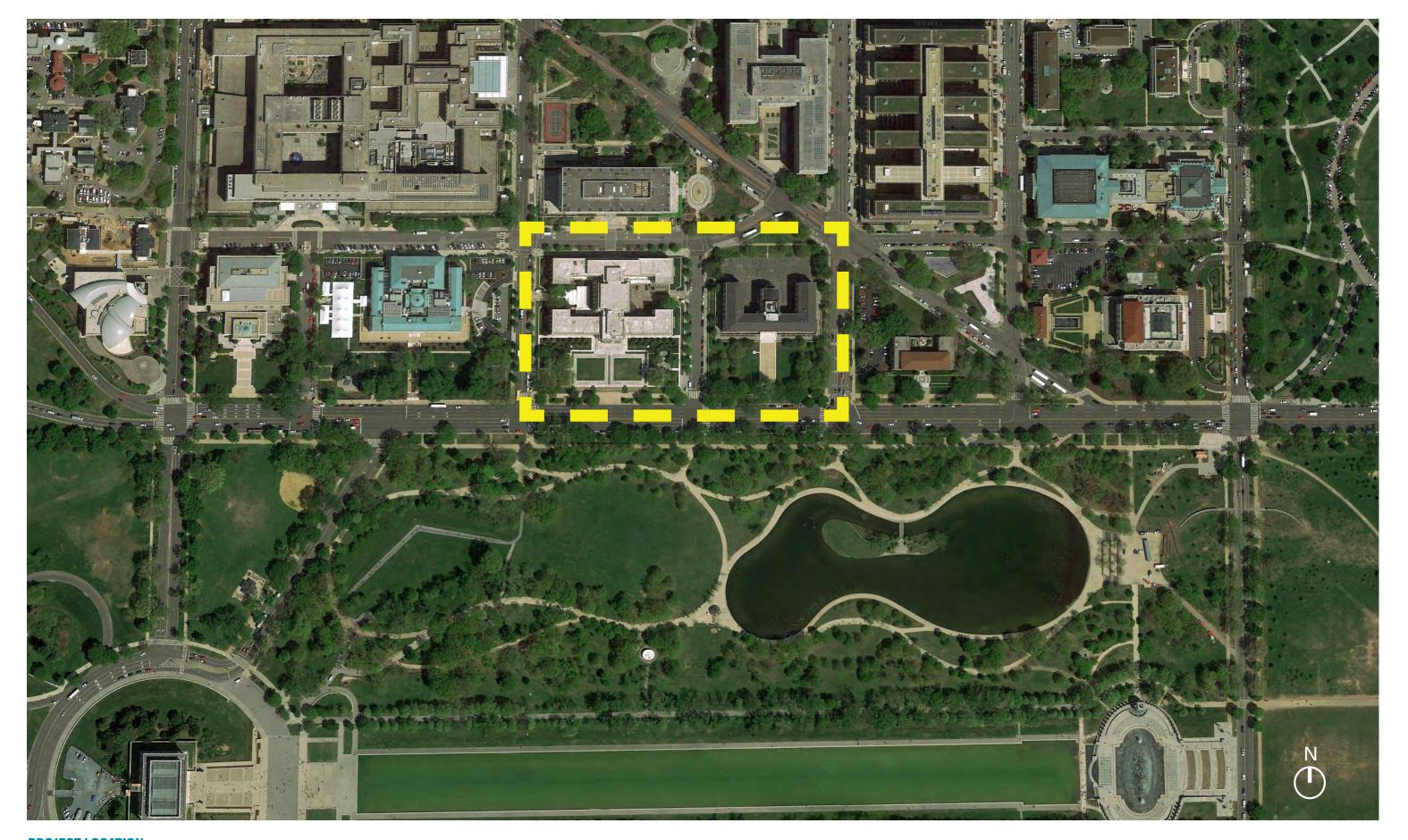
HARMONIOUS WITH THE EXISTING HISTORIC BUILDINGS

ENDURING IN VALUE

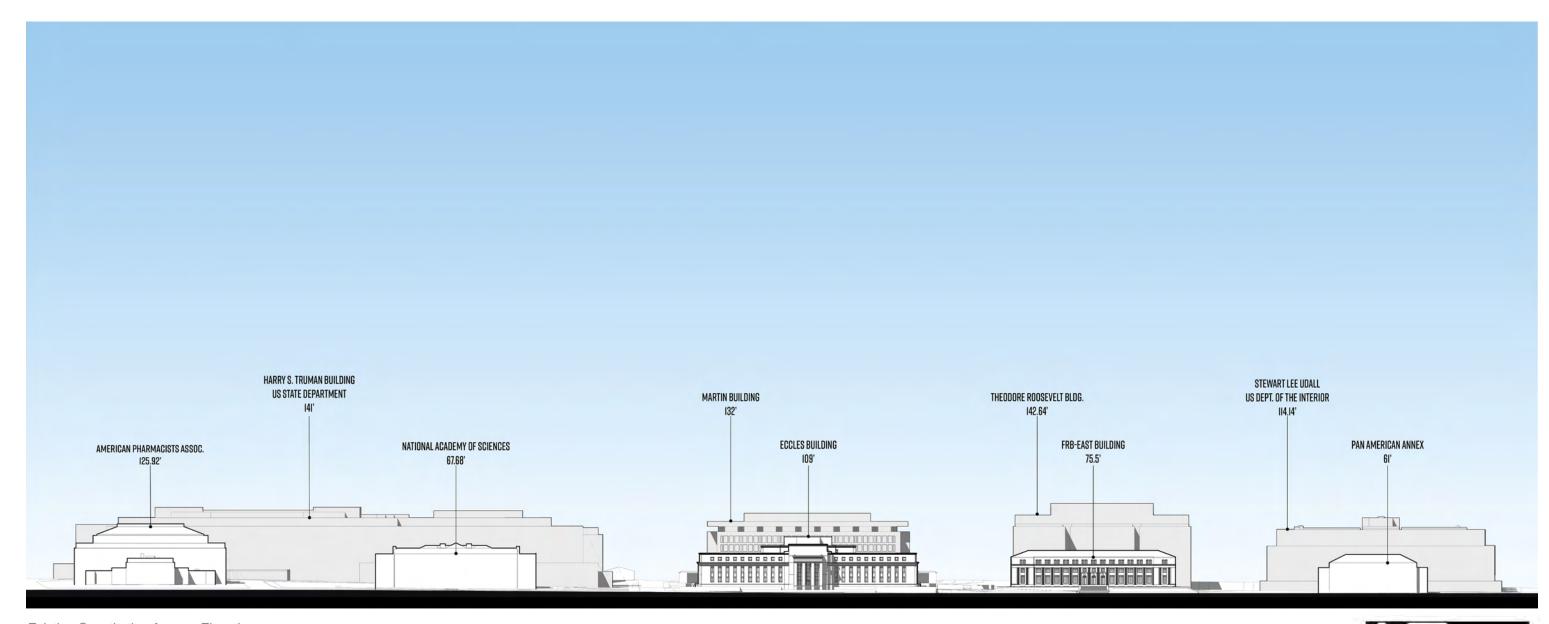
EXPRESSIVE OF OUR OWN TIME

RESTRAINED AND CALM

URBAN CONTEXT



PROJECT LOCATION



Existing Constitution Avenue Elevation



American Pharmacists Assoc. South Facade



National Academy of Sciences South Facade



Eccles Building South Facade



FRB-East Building South Facade



Pan American Annex South Facade

CONSTITUTION AVENUE ELEVATIONS



AERIAL VIEW OF WASHINGTON FROM THE LATE 1930'S

HISTORY



MARRINER S. ECCLES BUILDING, 1937



RENDERING OF VIEW FROM 20TH STREET AS CONSTRUCTED

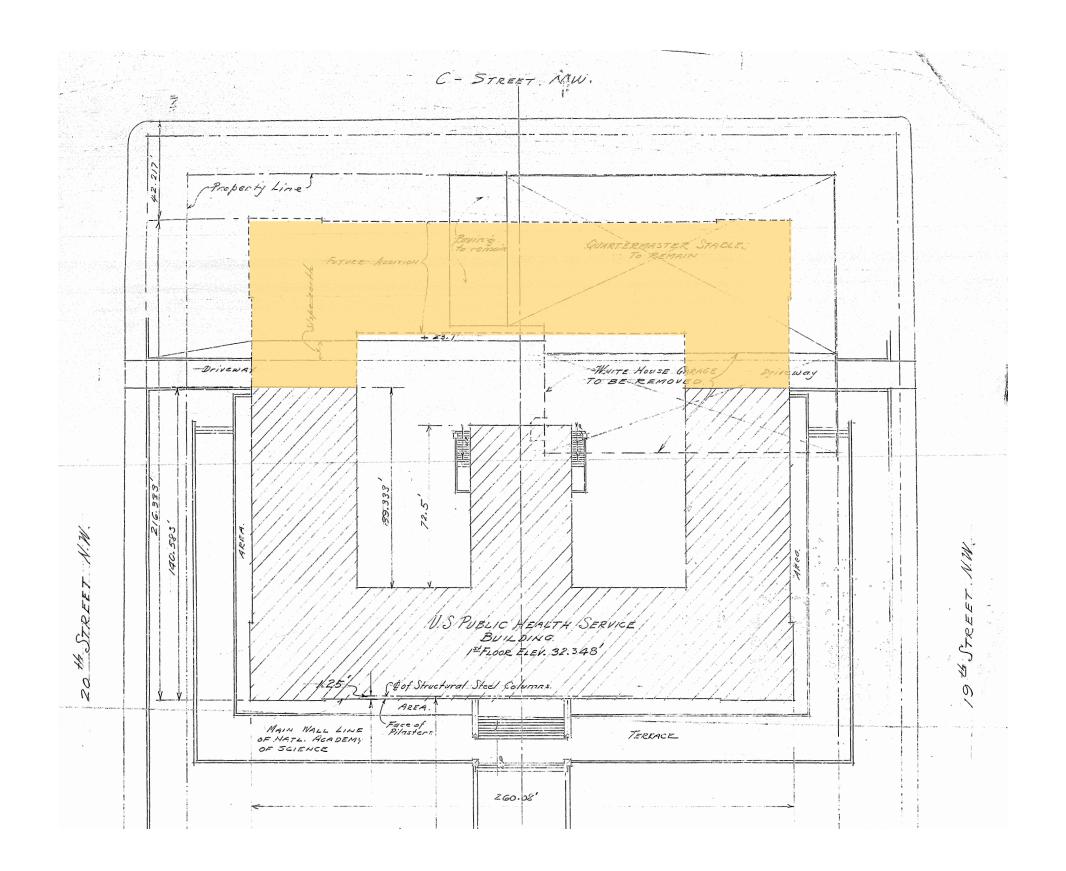


RENDERING OF VIEW FROM 20TH STREET WITH PROPOSED "INFILL"

JANUARY 16, 2020



FRB-EAST BUILDING, CA. 1933



ECCLES EXISTING CONDITION PHOTOGRAPHS



South Facade








Courtyard Fountain




East Courtyard

ECCLES EXISTING CONDITION PHOTOGRAPHS




East Facade



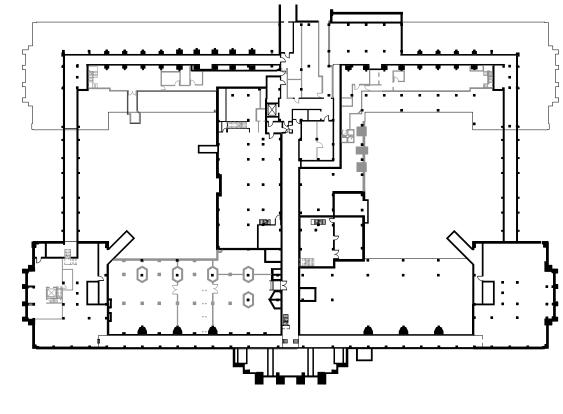




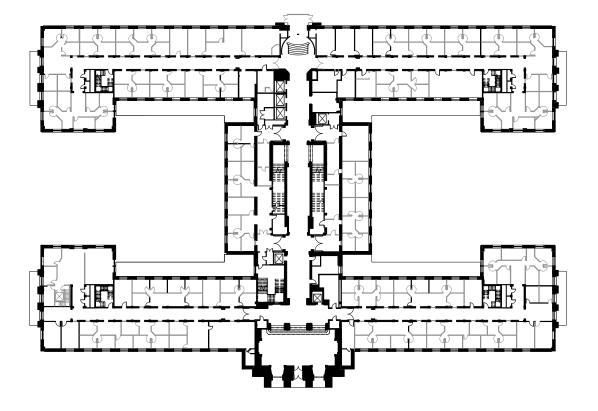
Board Room

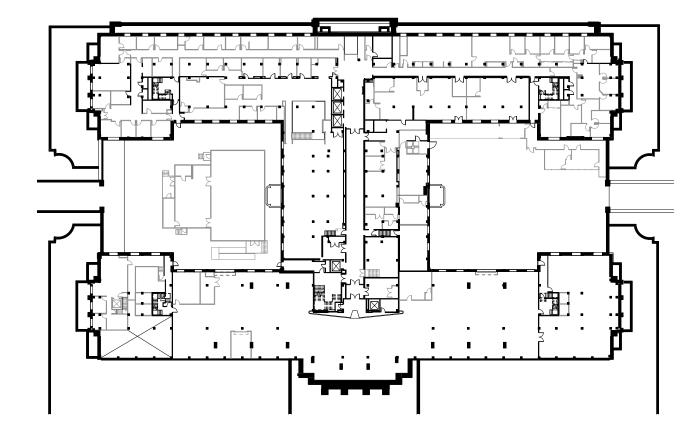


ECCLES EXISTING FLOOR PLANS



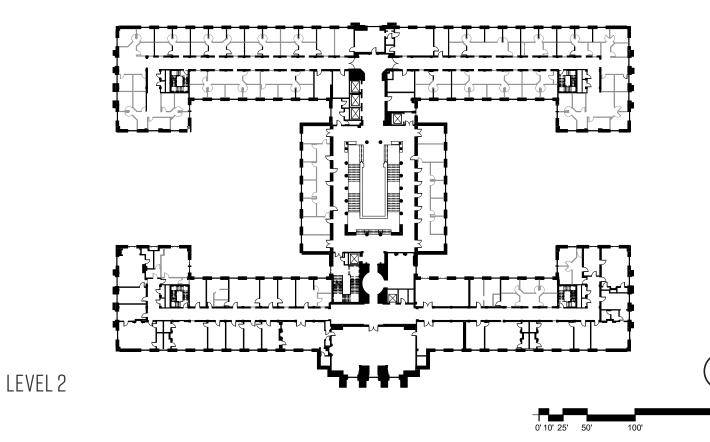
LEVEL C2





LEVEL CI

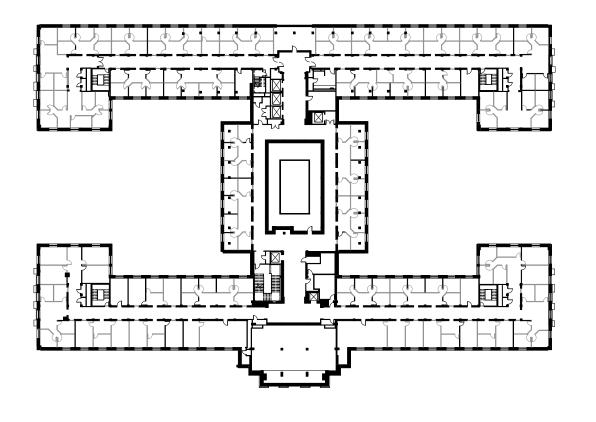
ECCLES / FRB-EAST DESIGN | CFA MEETING

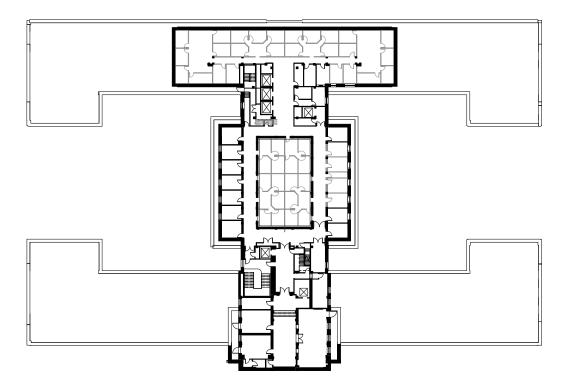


EXISTING CONDITIONS

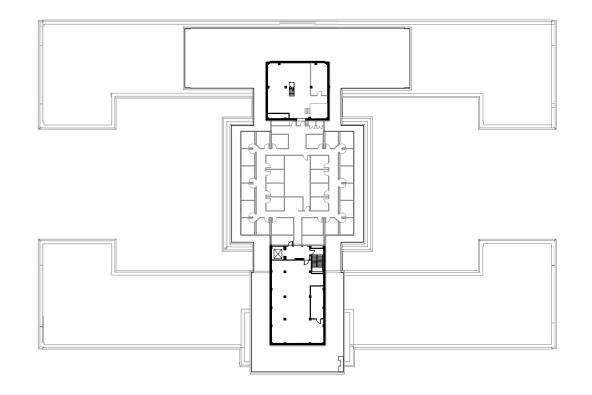
LEVEL I

ECCLES EXISTING FLOOR PLANS

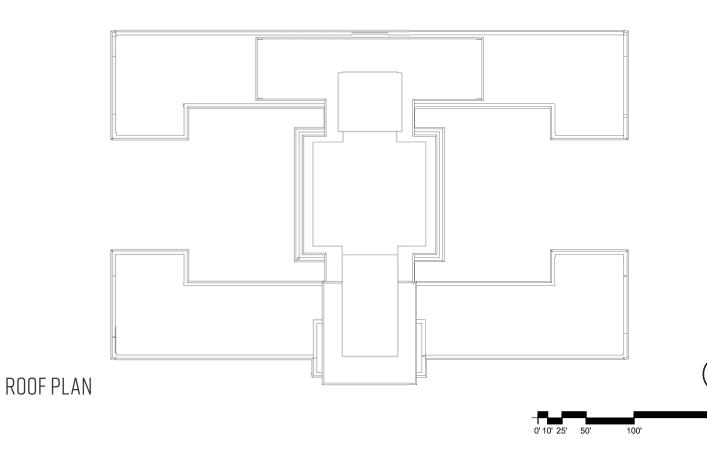




LEVEL 3



LEVEL 4



EXISTING CONDITIONS

LEVEL 5

FRB-EAST EXISTING CONDITION PHOTOGRAPHS



South Facade








North F



FRB-EAST EXISTING CONDITION PHOTOGRAPHS




North Facade



Typical Office Corridor

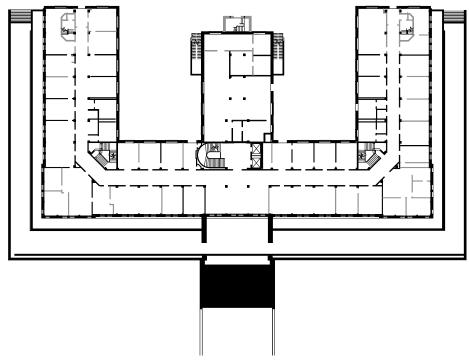


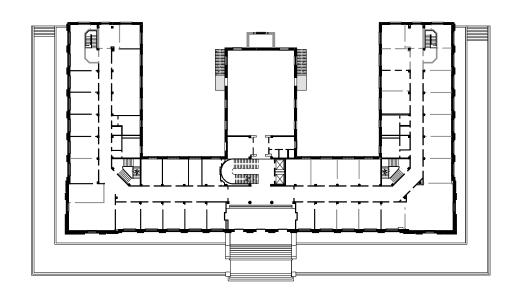
Surgeon General's Office



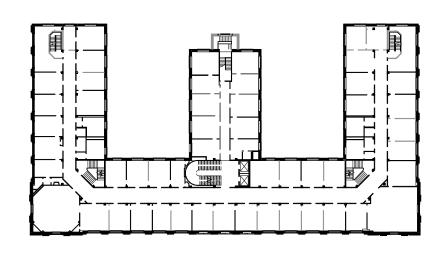
Main Stair

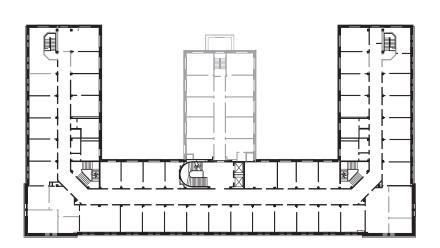
FRB-EAST EXISTING FLOOR PLANS





LEVEL CI LEVEL I

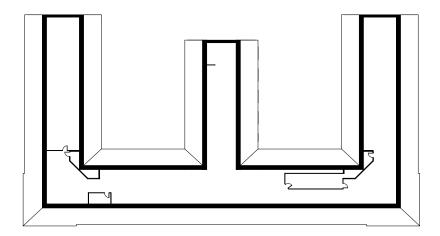




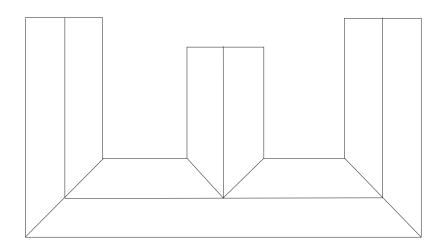
LEVEL 2 LEVEL 3

N 110' 25' 50' 100' 200'

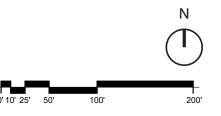
FRB-EAST EXISTING FLOOR PLANS



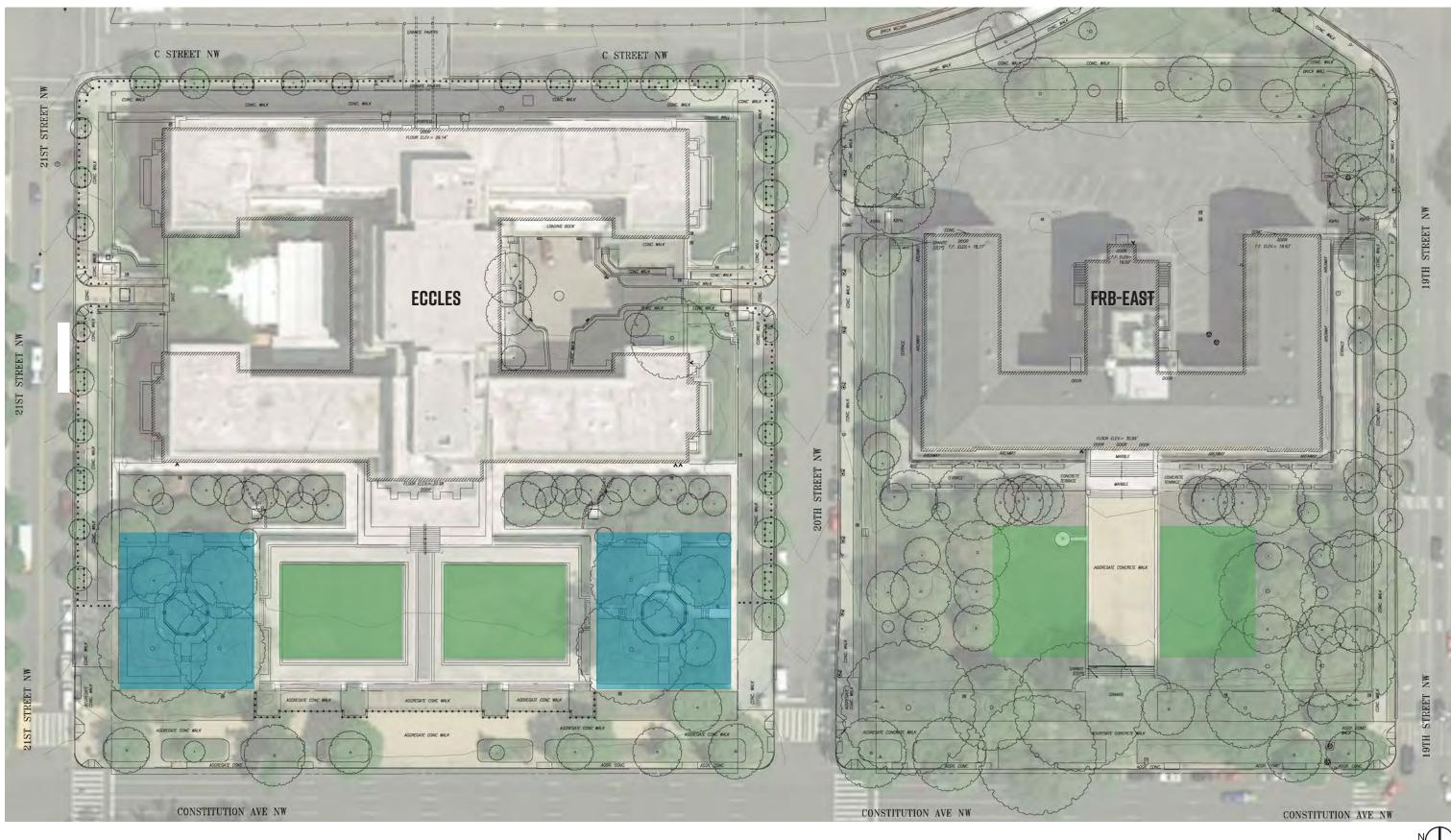
ATTIC



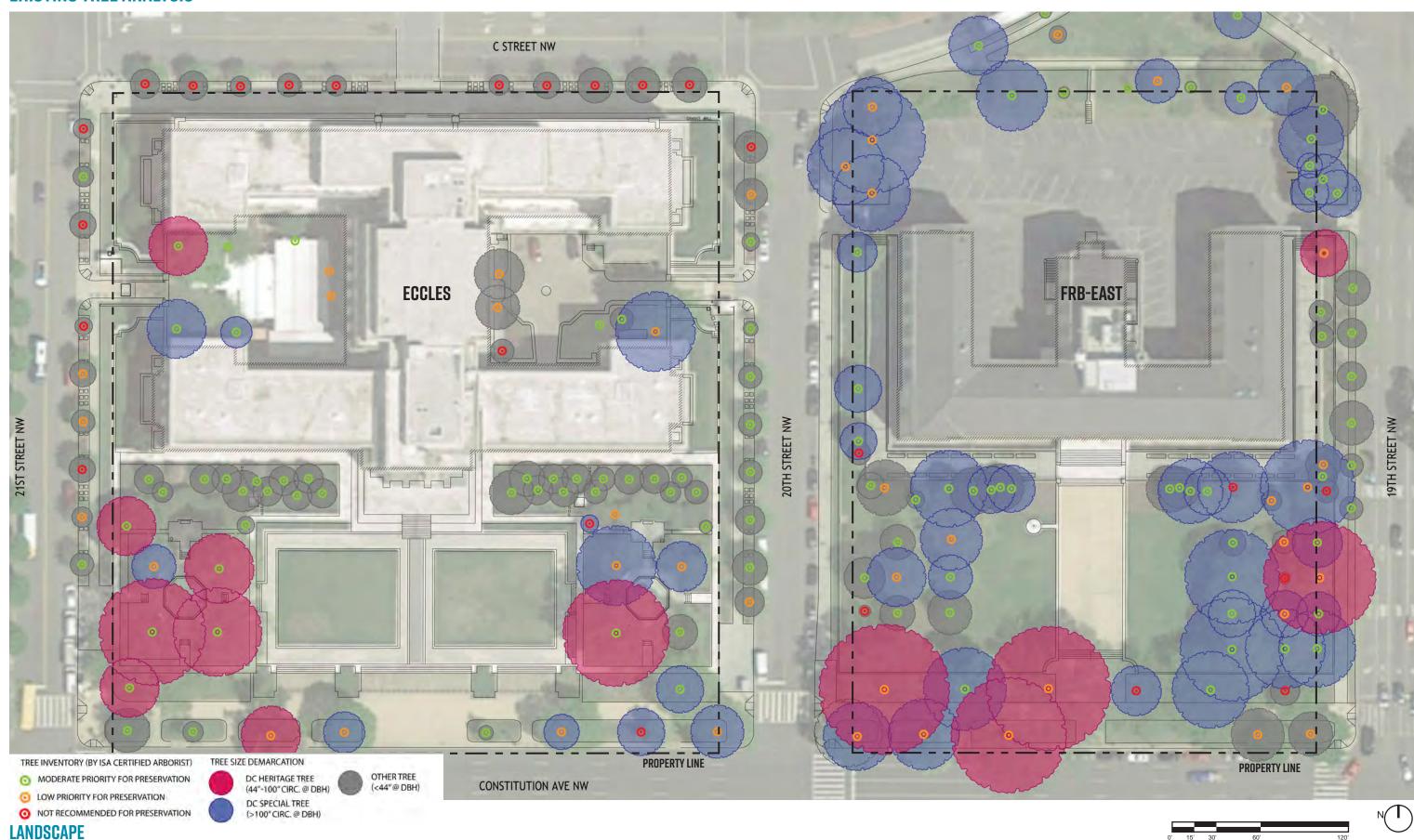
ROOF



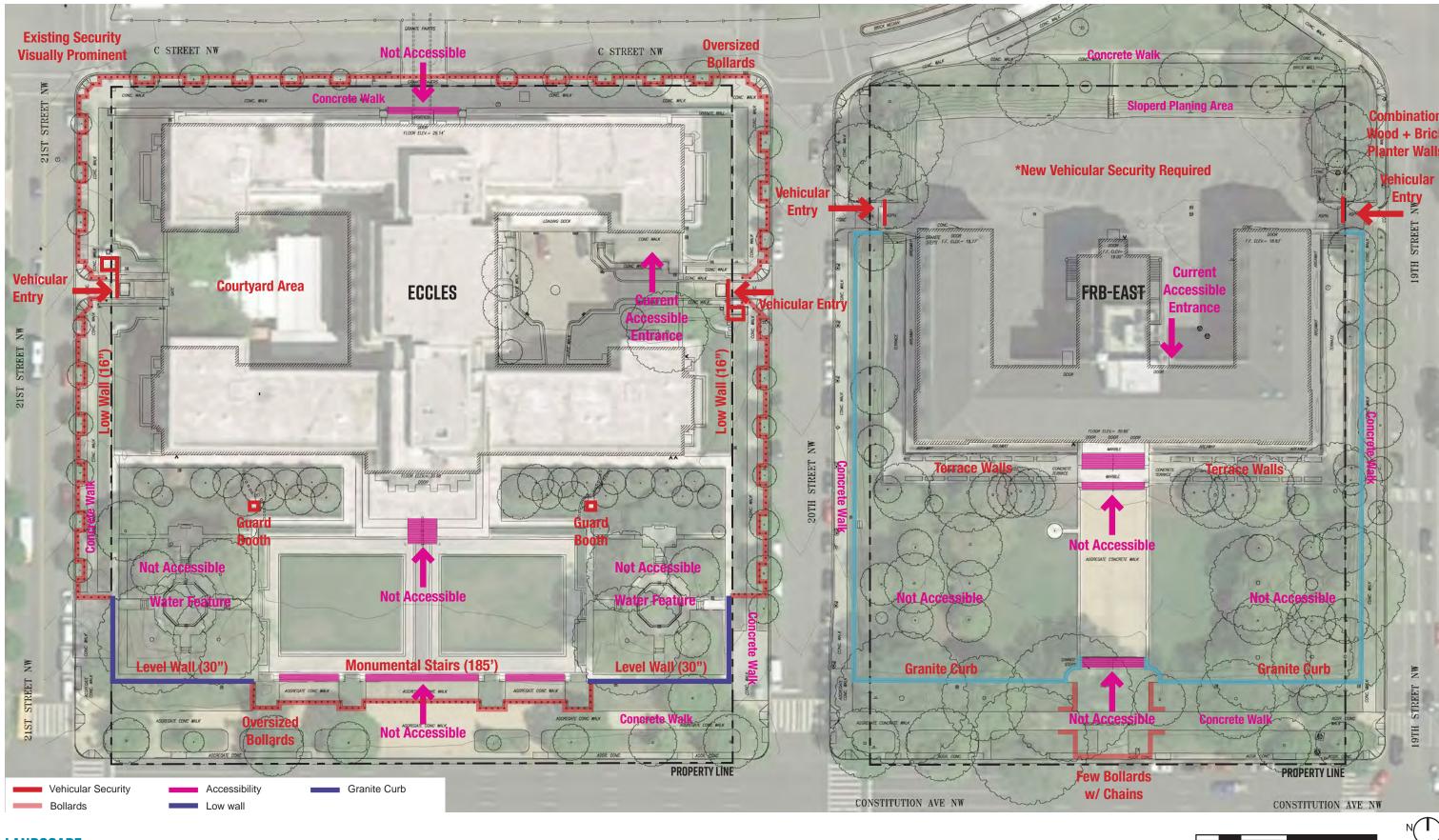
EXISTING SITE PLAN



EXISTING TREE ANALYSIS




EXISTING SITE ANALYSIS - ACCESSIBILITY & SECURITY



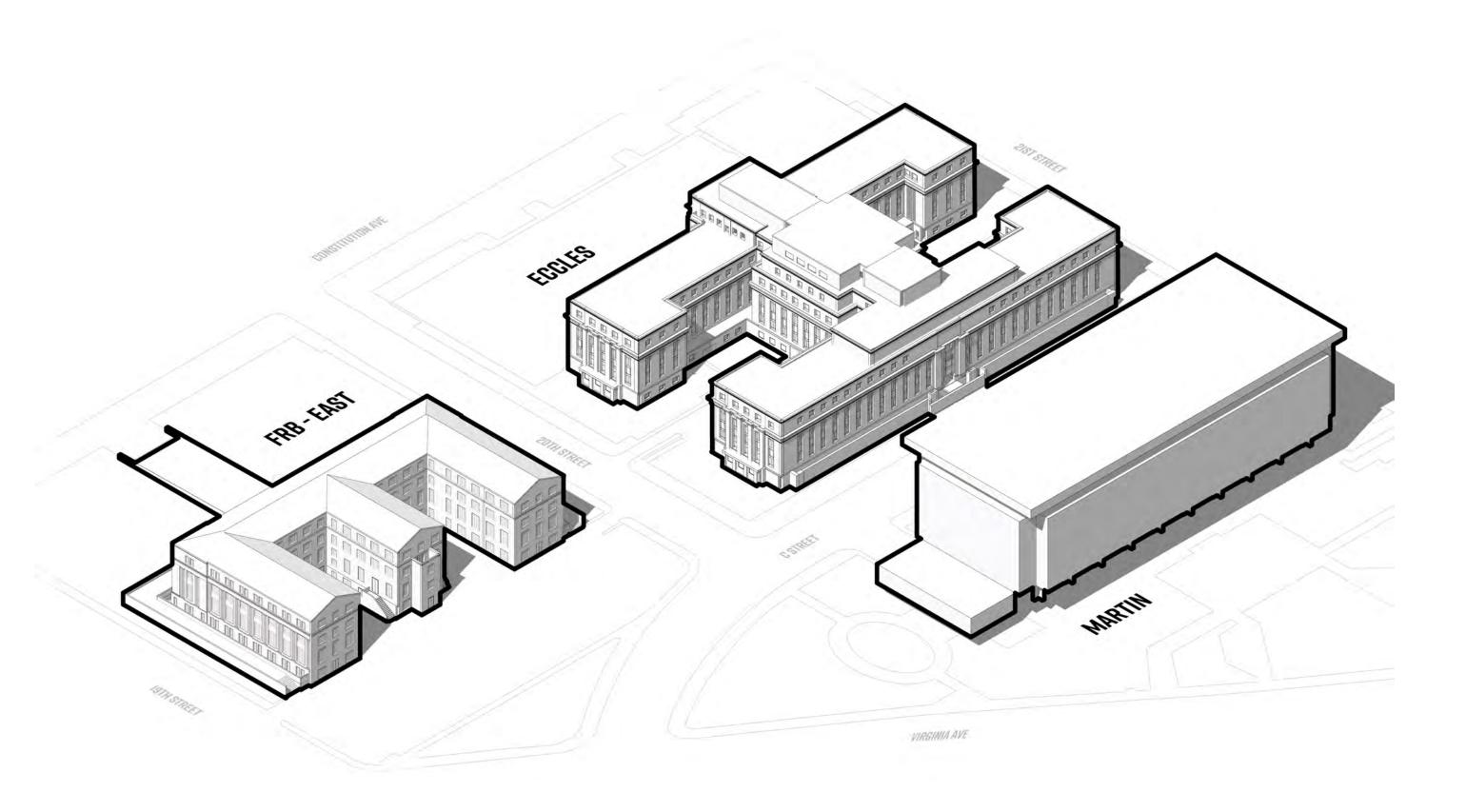
MASSING STUDIES & DIAGRAMS







	OPTION A	OPTION B	OPTION C
ECCLES			
EAST COURTYARD	CONVERTED TO ATRIUM	CONVERTED TO ATRIUM	CONVERTED TO ATRIUM
WEST COURTYARD	MAINTAINED AS COURTYARD	CONVERTED TO ATRIUM	MAINTAINED AS COURTYARD
INFILL SETBACK - FEET	5 FEET	18 FEET	5 FEET
COURTYARD WALLS	REMOVED	MODIFIED	REMOVED
GOVERNORS PARKING	MAINTAINED IN LOCATION	RELOCATED	MAINTAINED IN LOCATION
FRB-EAST			
HEIGHT OF ADDITION	6 LEVELS PLUS PENTHOUSE	5 LEVELS PLUS PENTHOUSE	7 LEVELS PLUS PENTHOUSE
CENTER WING	MAINTAINED	REMOVED	MAINTAINED
POPULATION			
PROGRAM - 1,750 SEATS	-183	-46	-217
PARKING			
LOCATION	FRB-EAST SOUTH LAWN	FRB-EAST SOUTH LAWN	FRB-EAST ADDITION
PARKING ENTRANCE	19TH ST - TERRACE END	19TH ST - TERRACE END	19TH ST - UNDER ADDITION
PARKING EXIT	20TH ST - TERRACE END	20TH ST - MID TERRACE	20TH ST - UNDER ADDITION
OPTION COMPARISON			



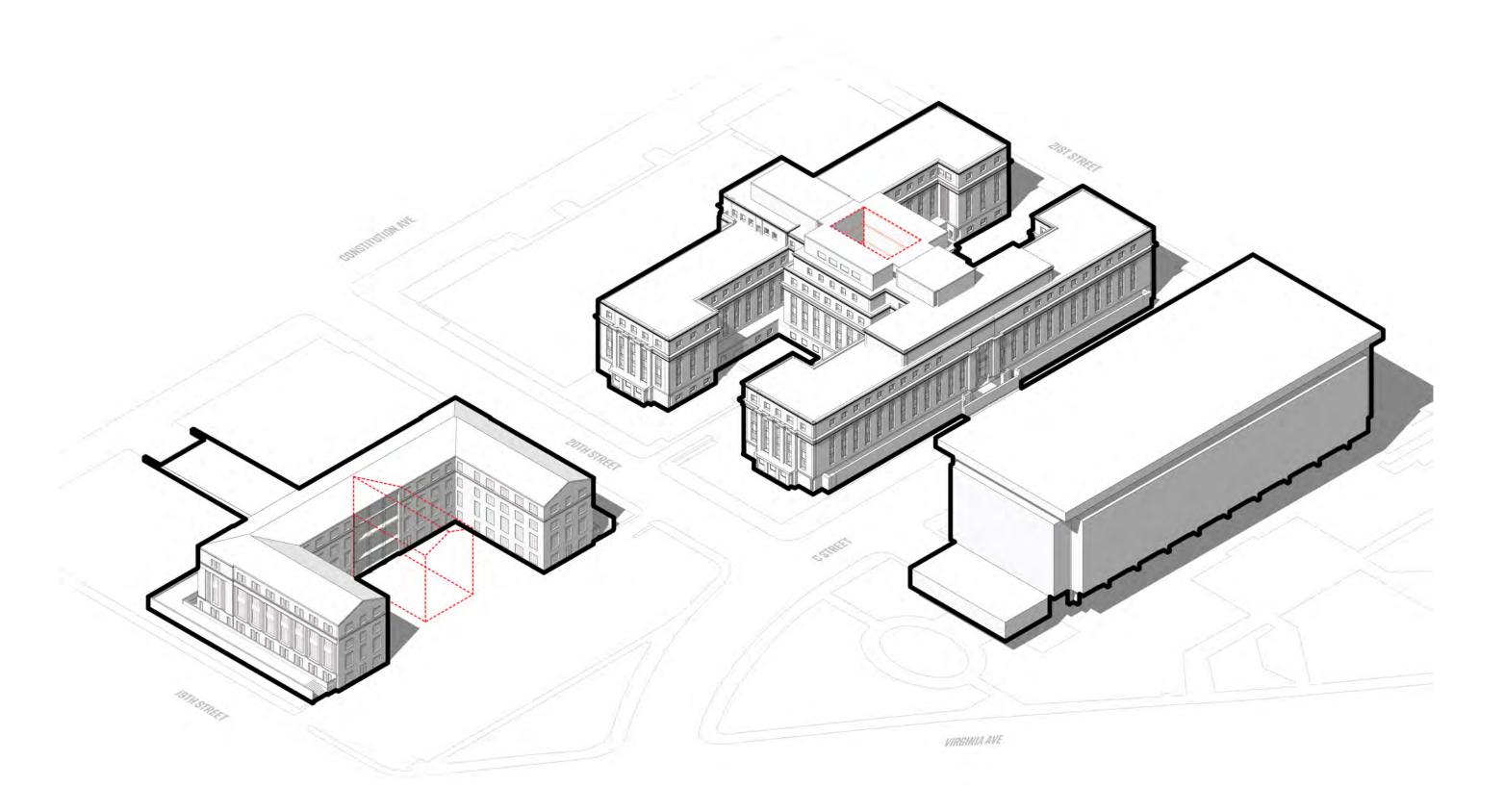
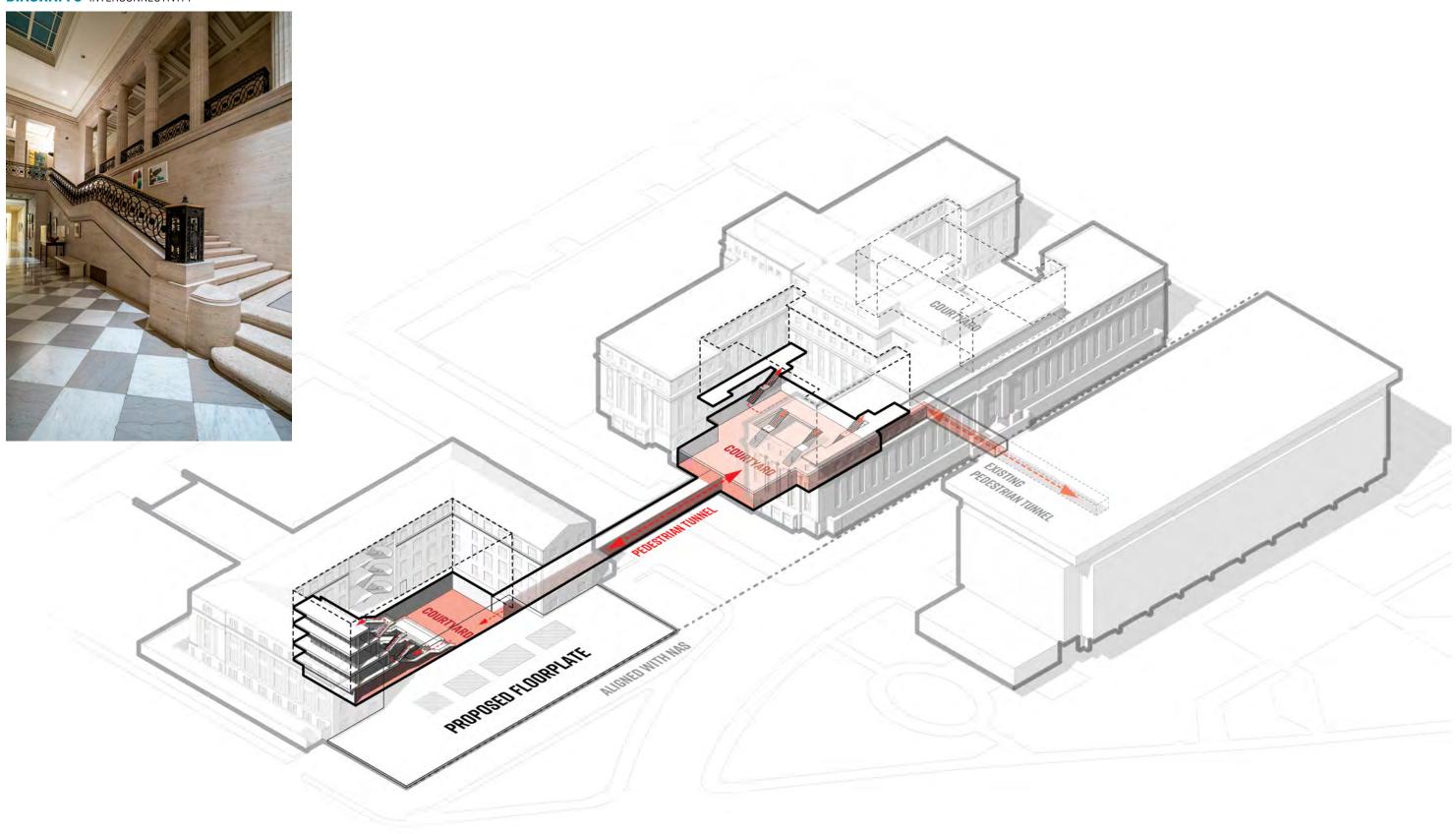
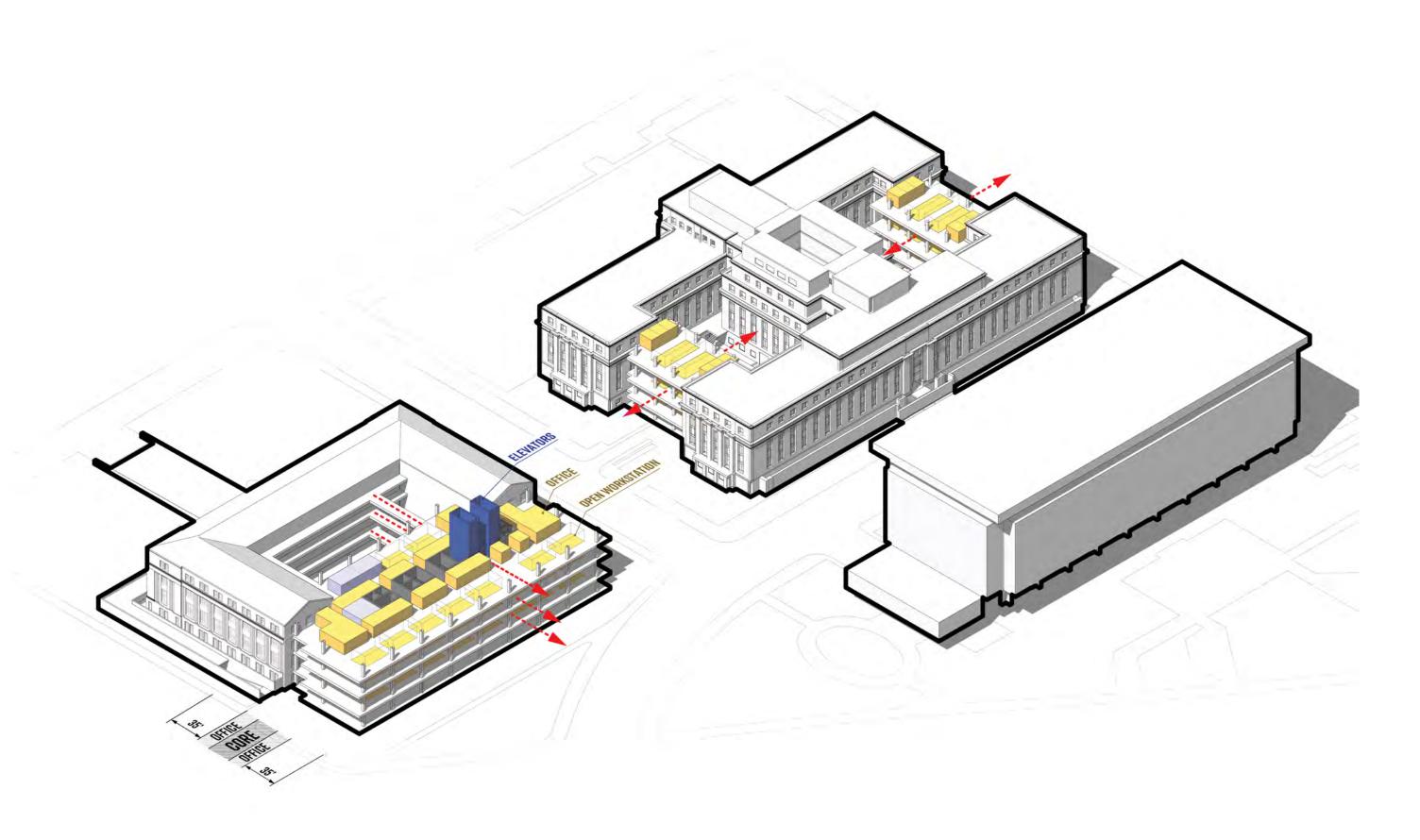
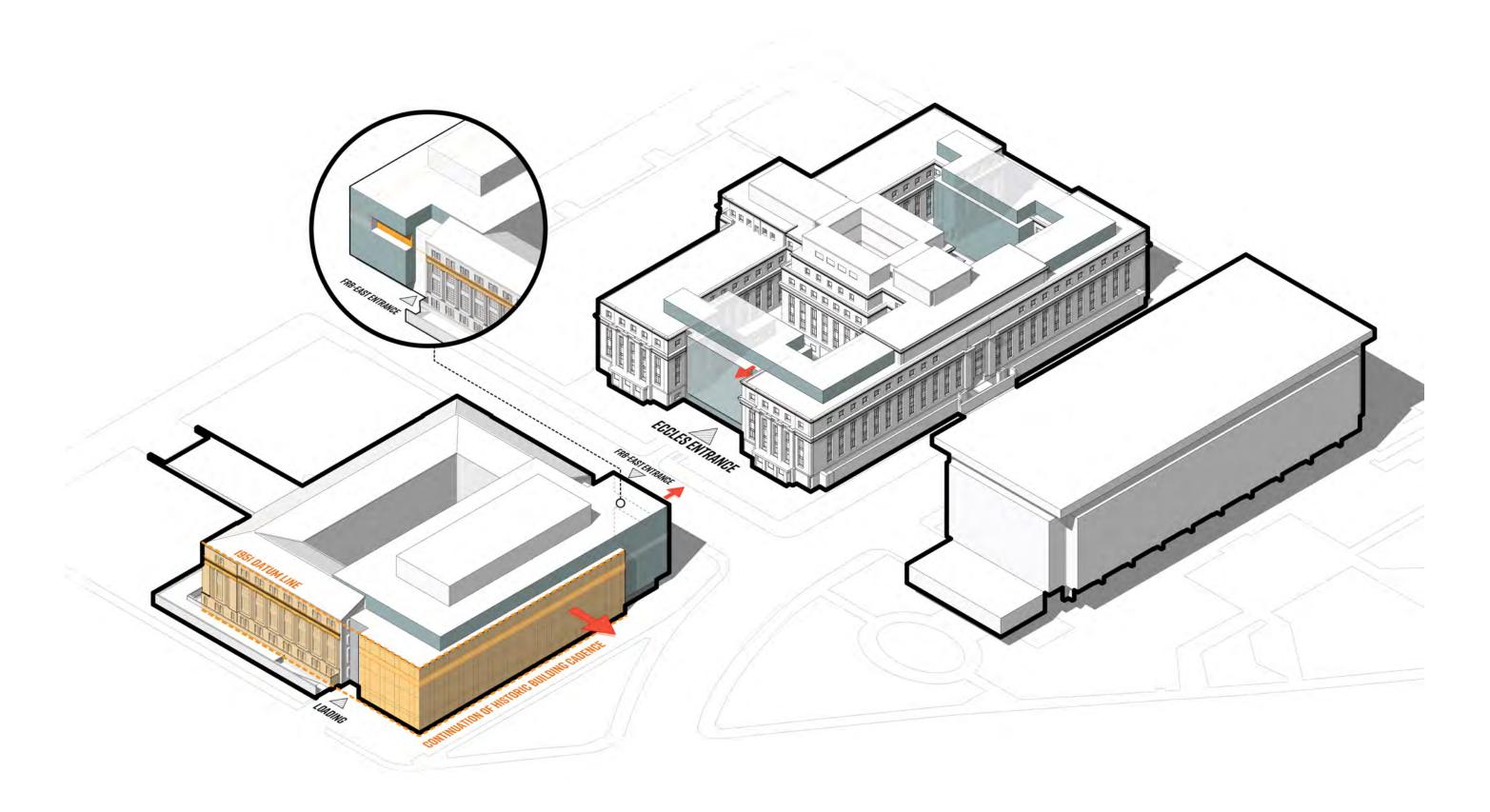
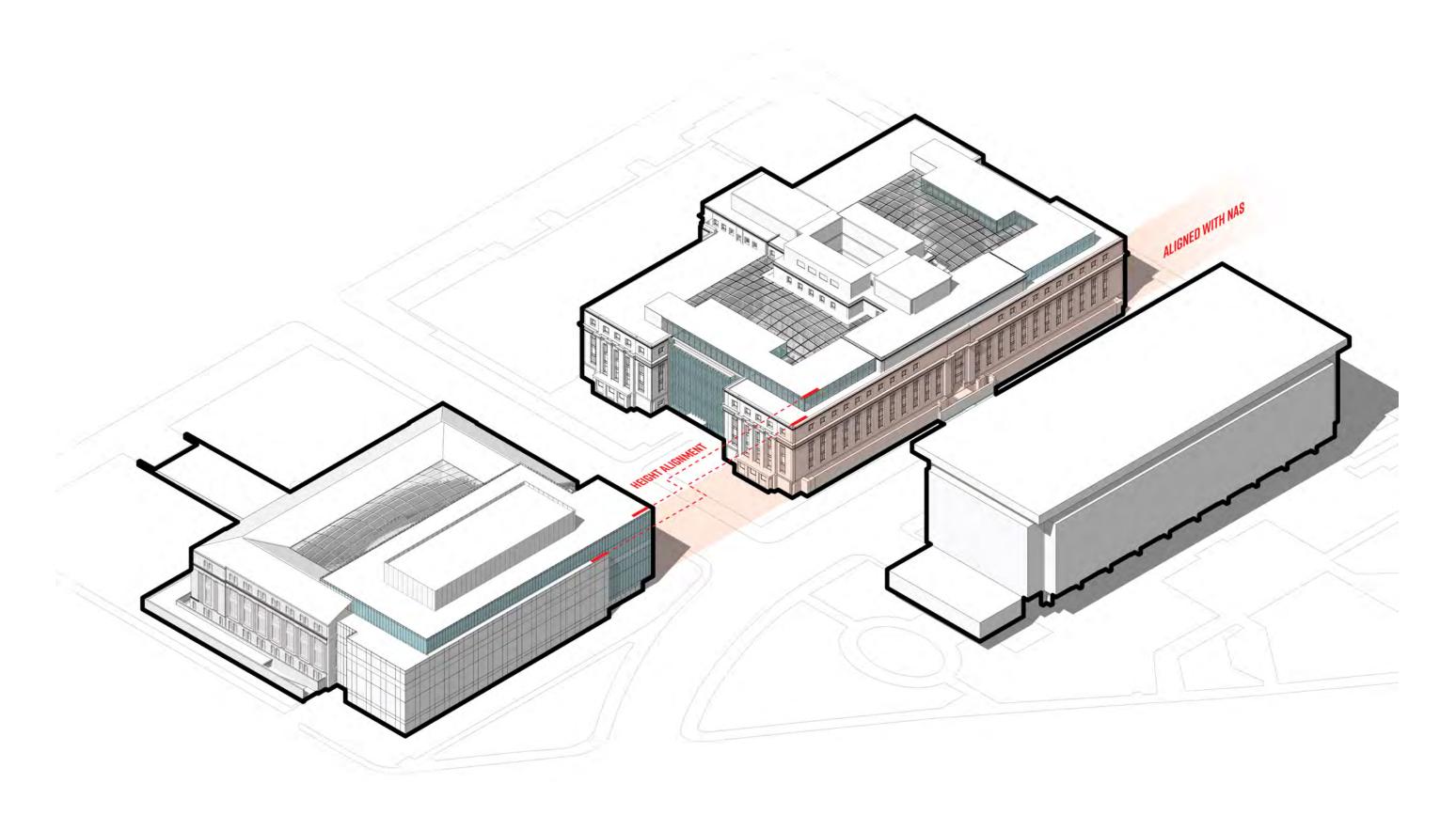


DIAGRAM 3 INTERCONNECTIVITY

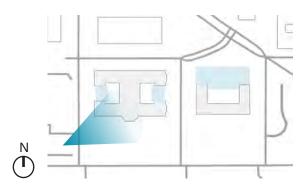








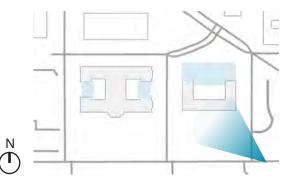
PROPOSED DESIGN







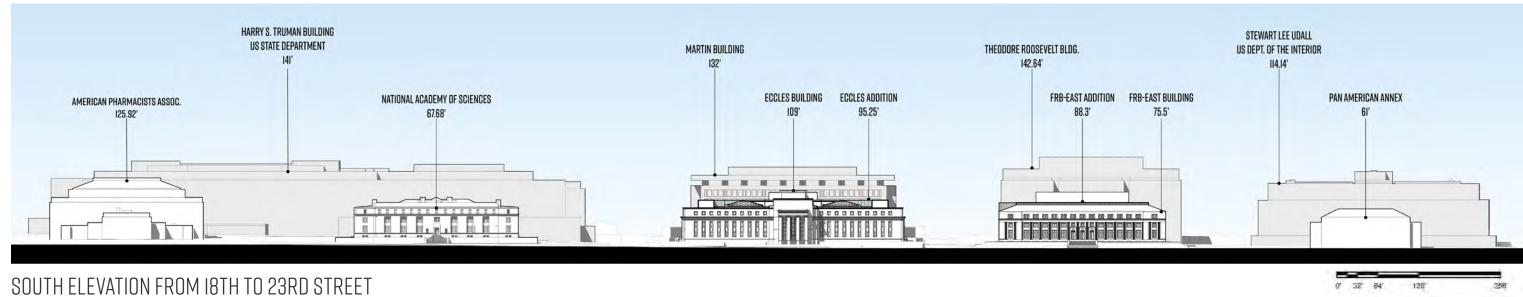
PERSPECTIVE FROM 21ST STREET AND CONSTITUTION AVENUE

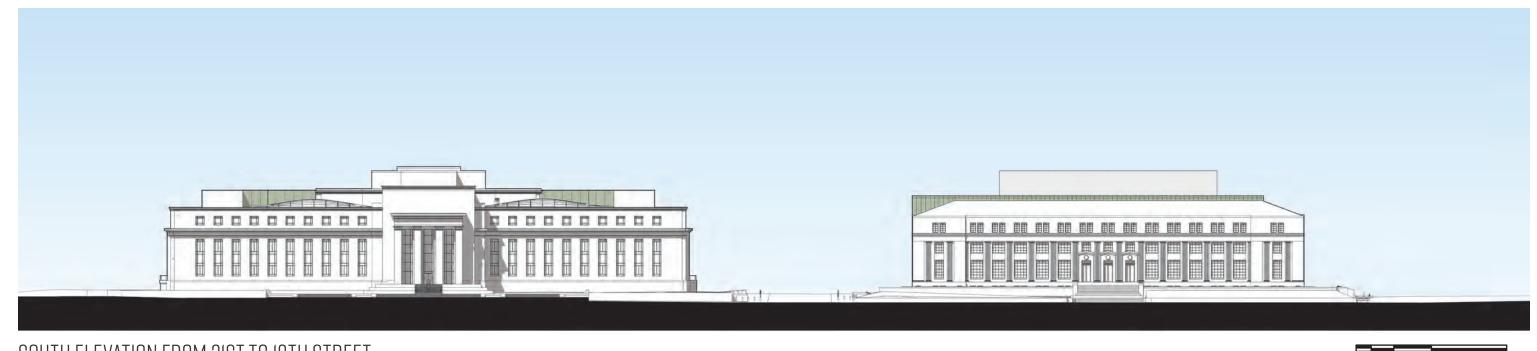






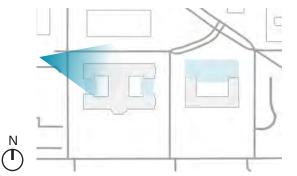
PERSPECTIVE FROM CONSTITUTION AVENUE AND 19TH STREET





SOUTH ELEVATION FROM 2IST TO 19TH STREET

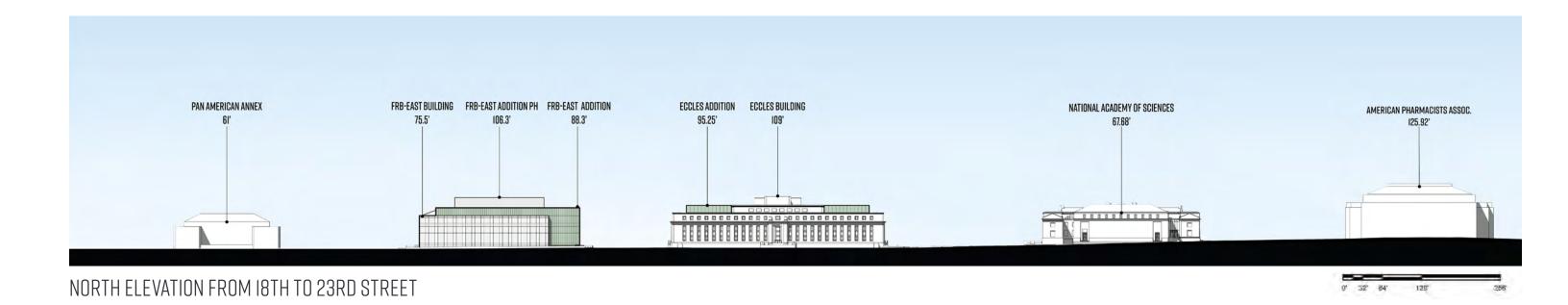
CONSTITUTION AVENUE ELEVATIONS




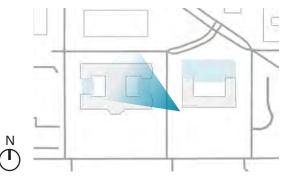




PERSPECTIVE FROM 21ST STREET AND C STREET LOOKING EAST











PERSPECTIVE OF ECCLES ENTRANCE ON 20TH STREET



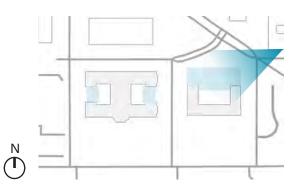
EAST ELEVATION



WEST ELEVATION

0' 10' 25' 50' 100

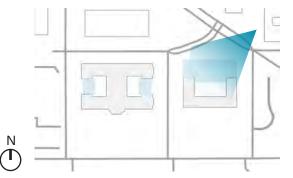
ECCLES ELEVATIONS







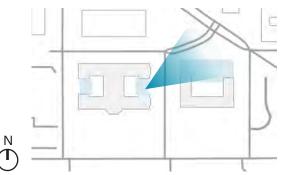
PERSPECTIVE FROM C STREET AND VIRGINIA AVENUE







PERSPECTIVE FROM C ST AND 20TH STREET








PERSPECTIVE FROM 20TH STREET



EAST ELEVATION



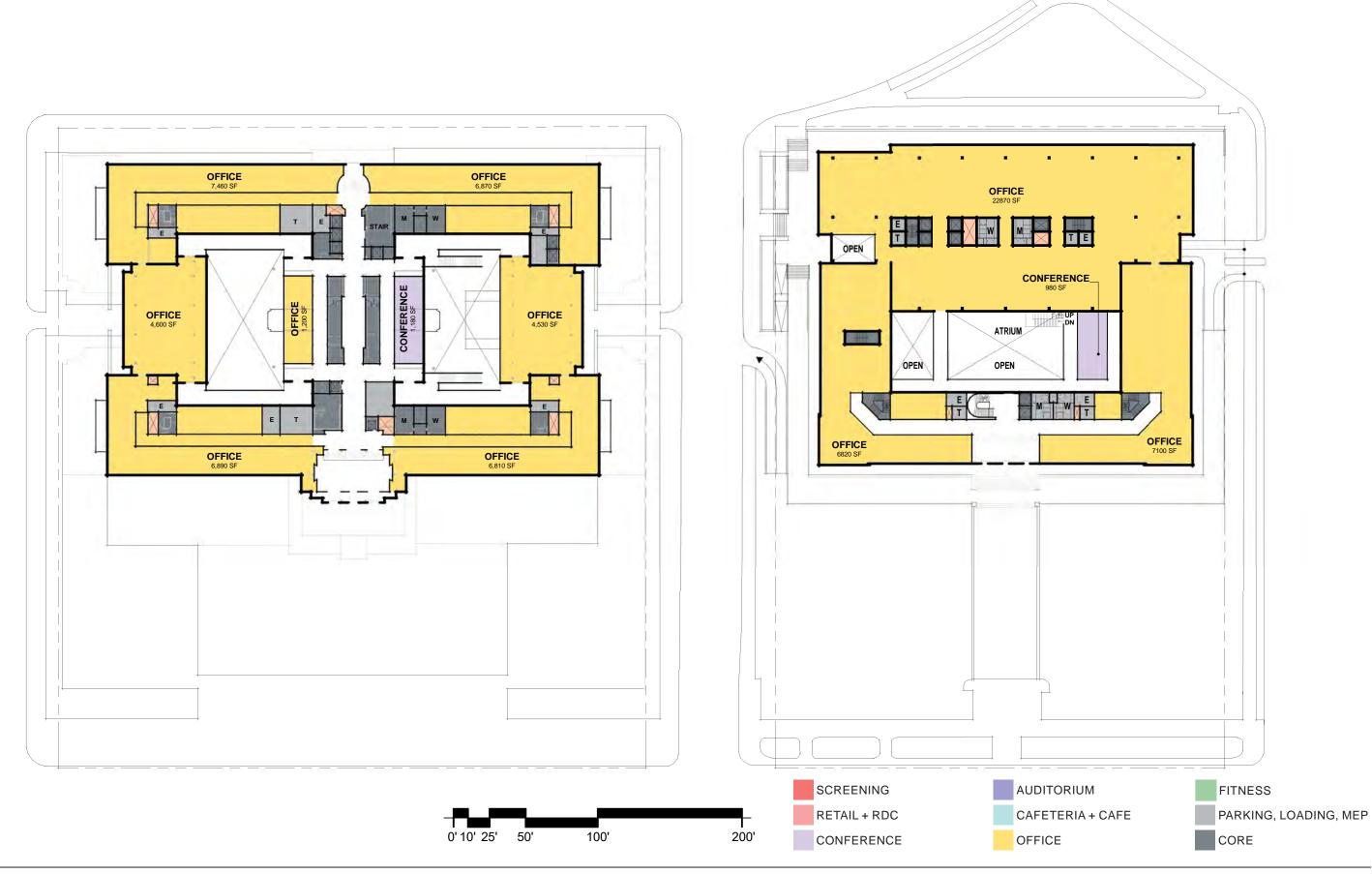
WEST ELEVATION



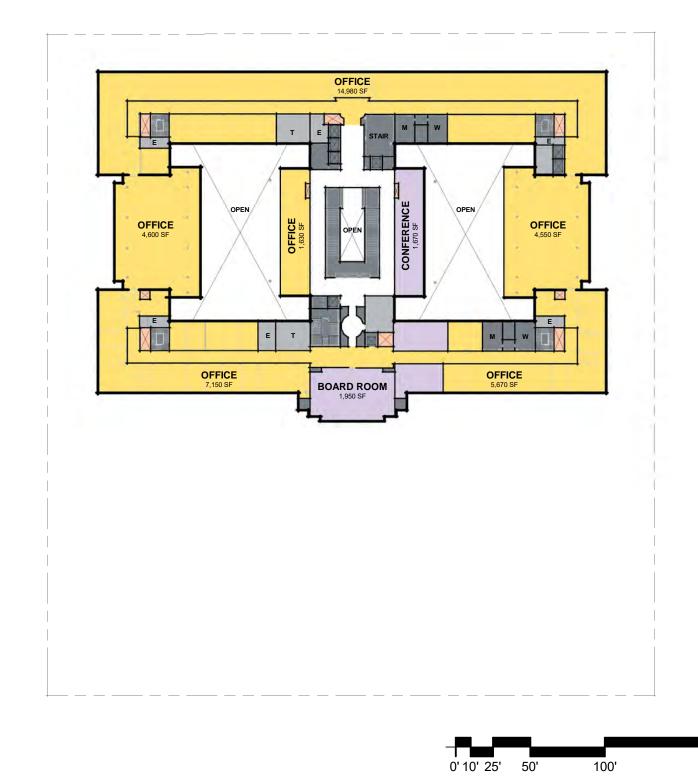
FRB-EAST ELEVATIONS

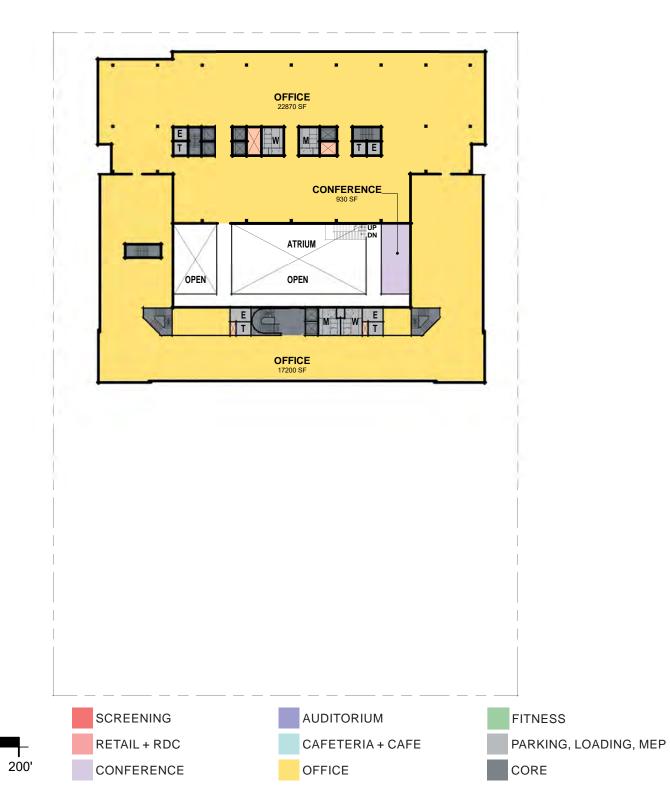
FLOOR PLANS



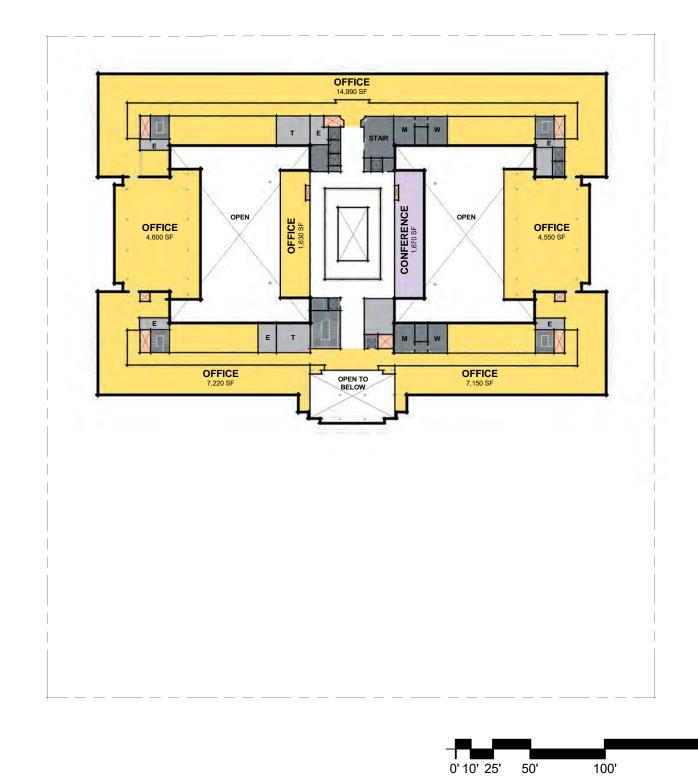


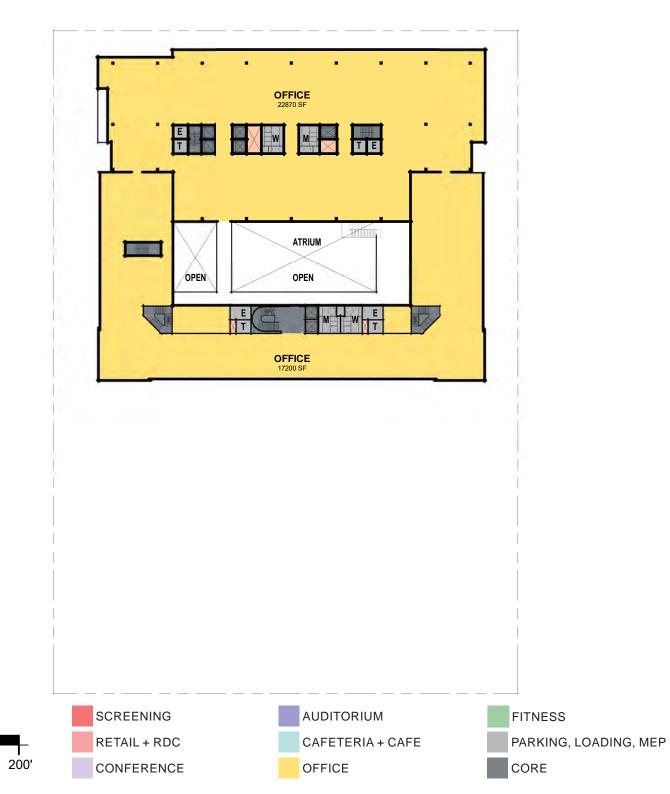
JANUARY 16, 2020



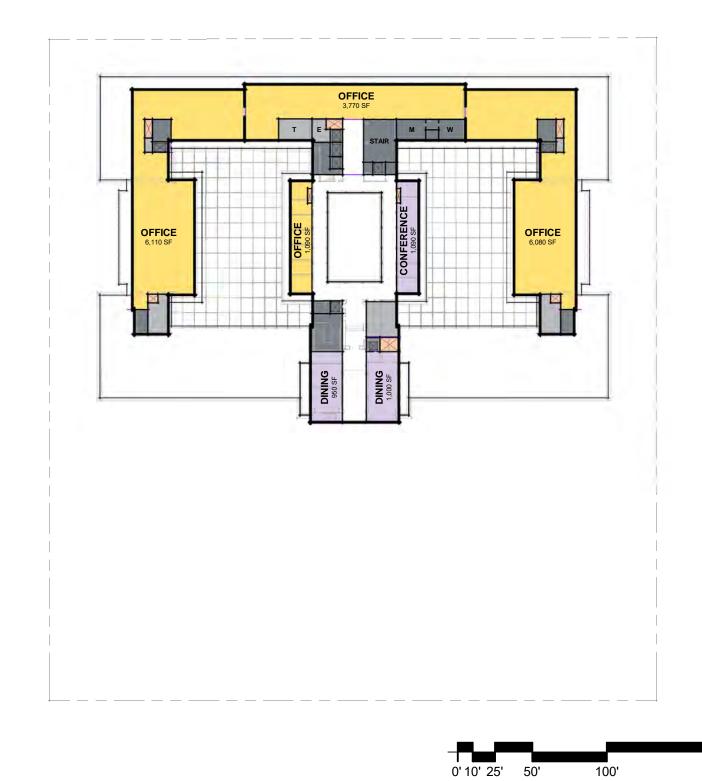


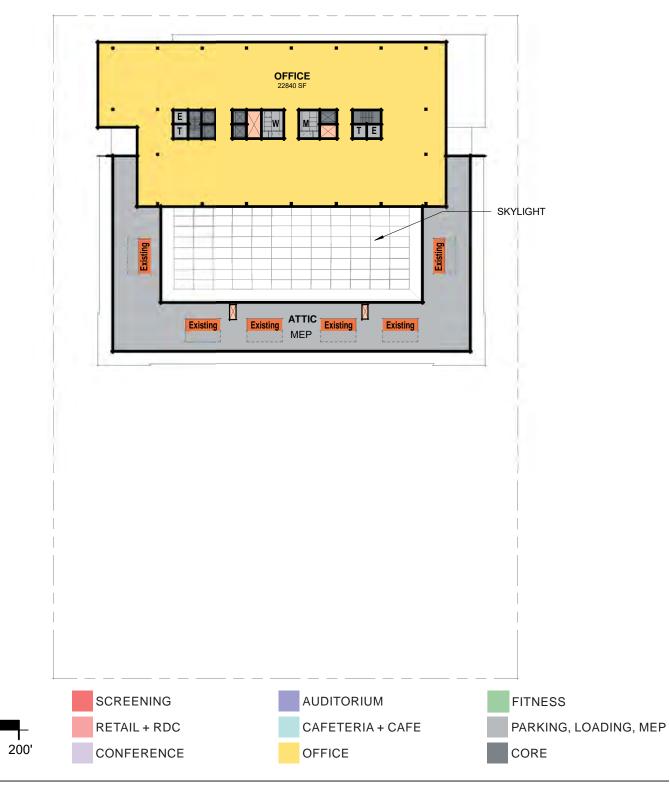
LEVEL 2





LEVEL 3





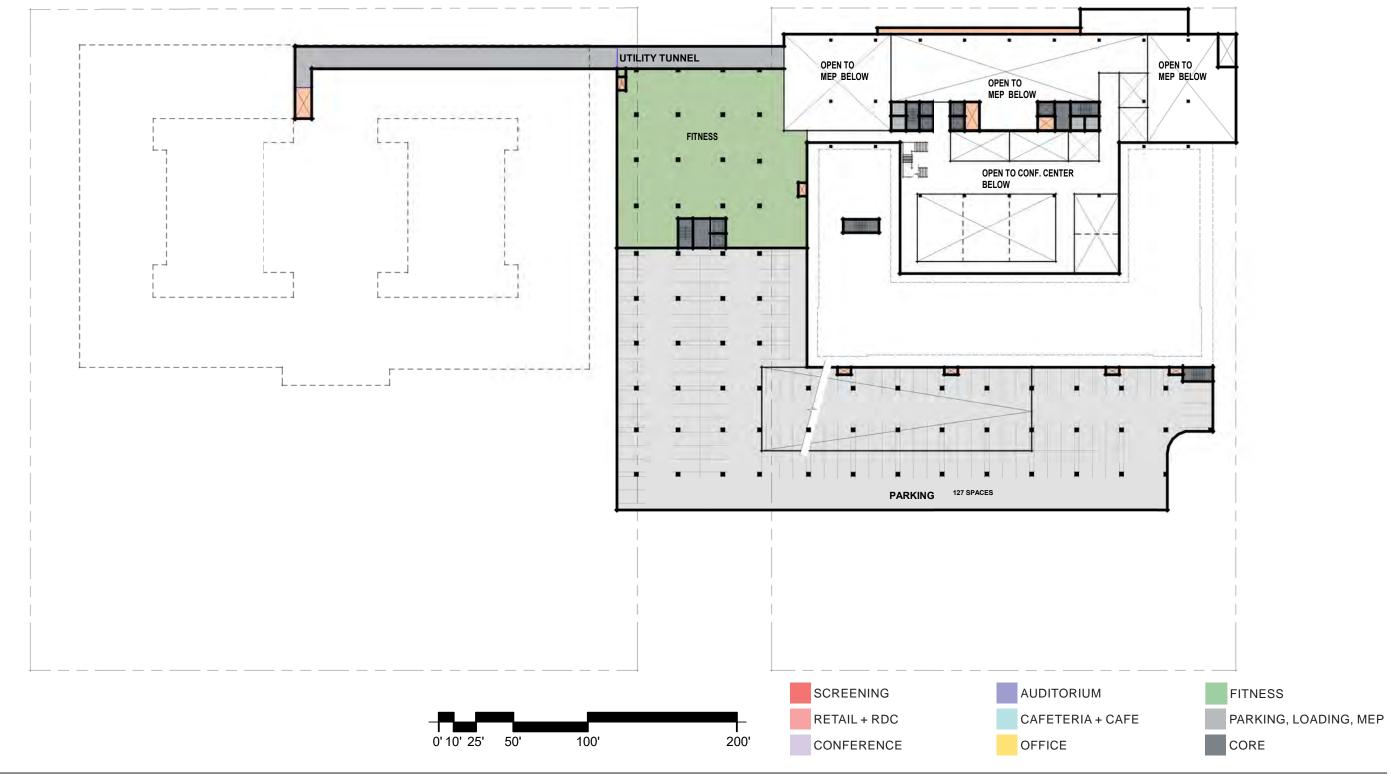
LEVEL 4

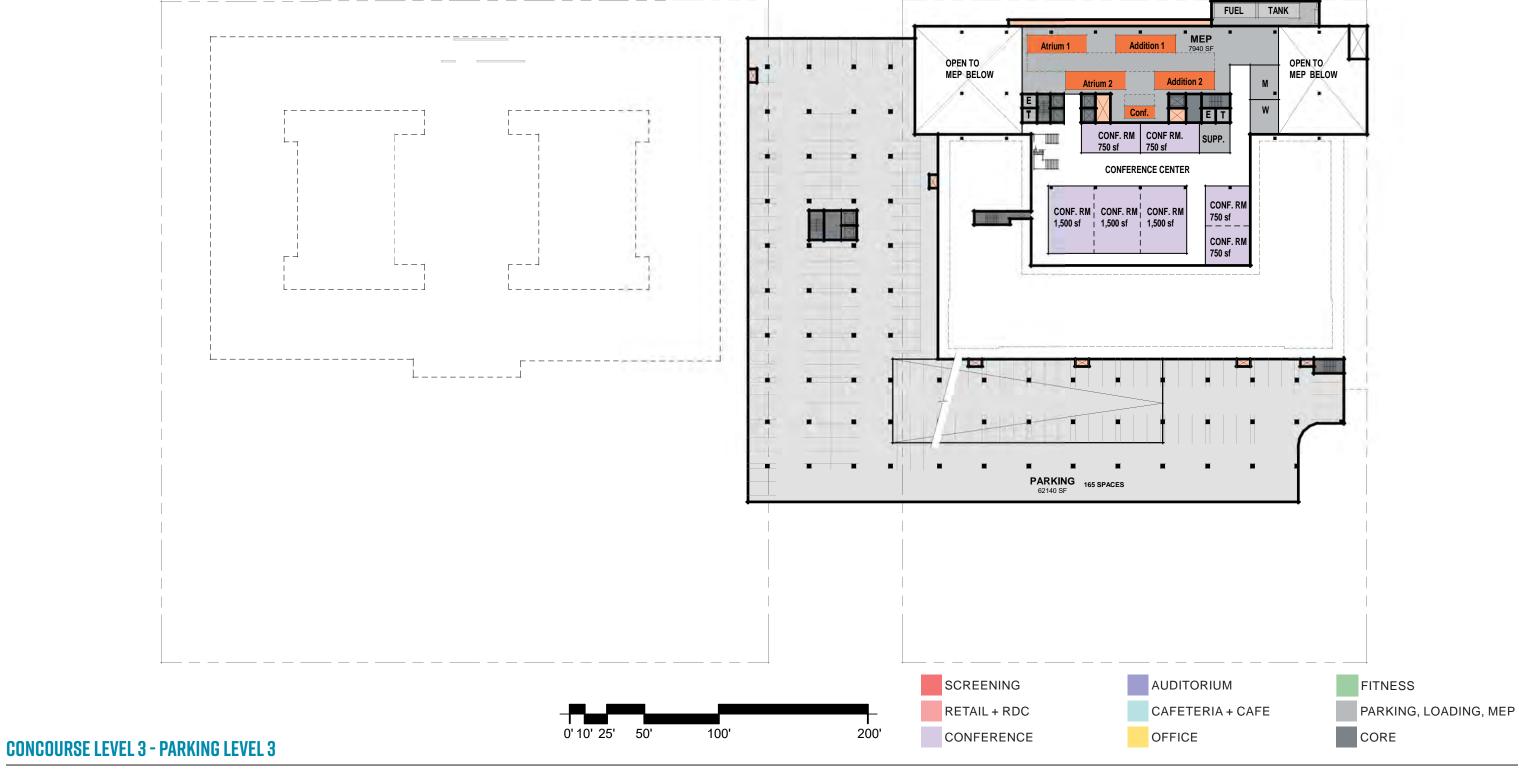


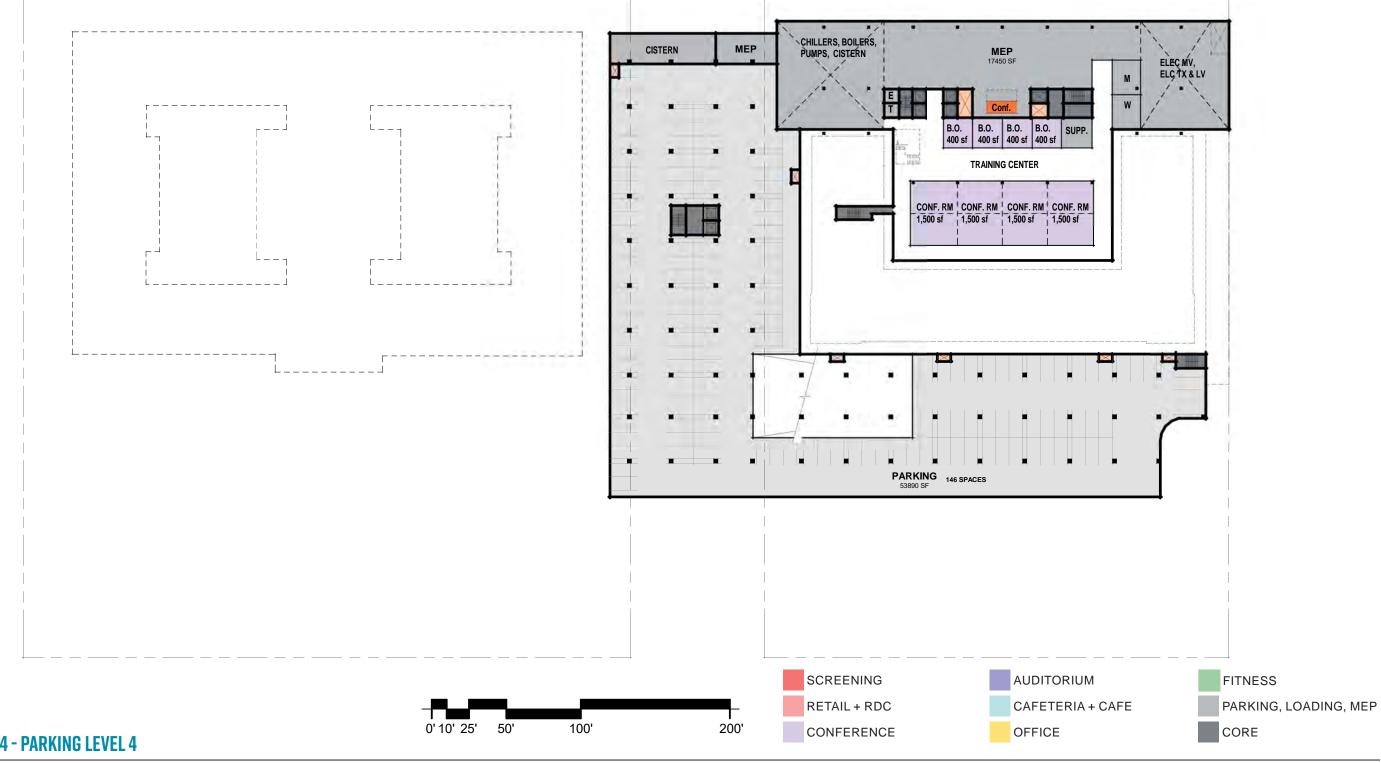




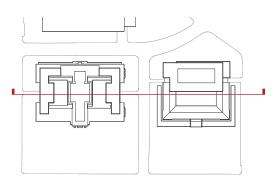
ECCLES / FRB-EAST DESIGN | CFA MEETING

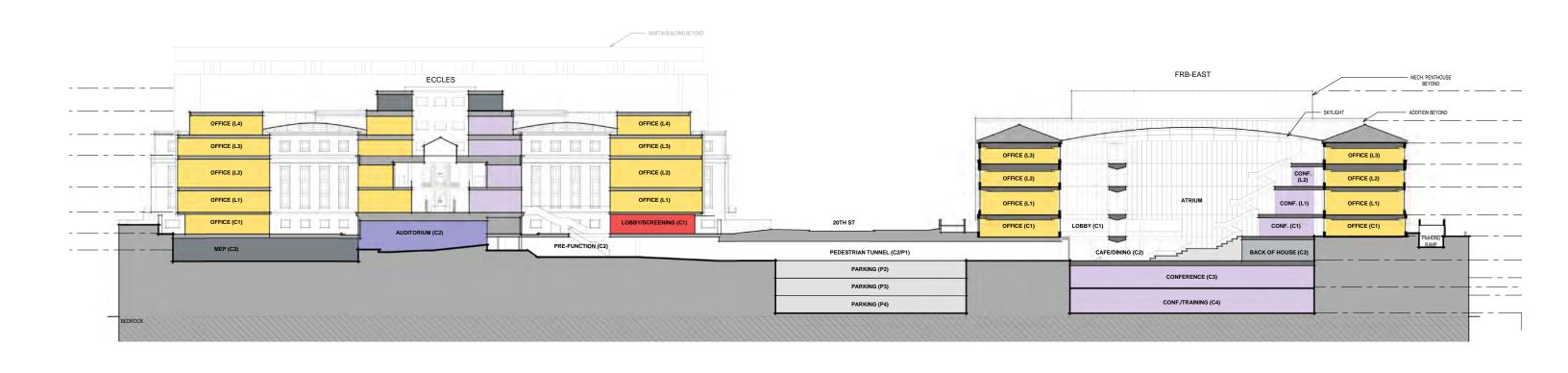






SECTIONS

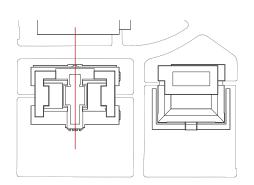


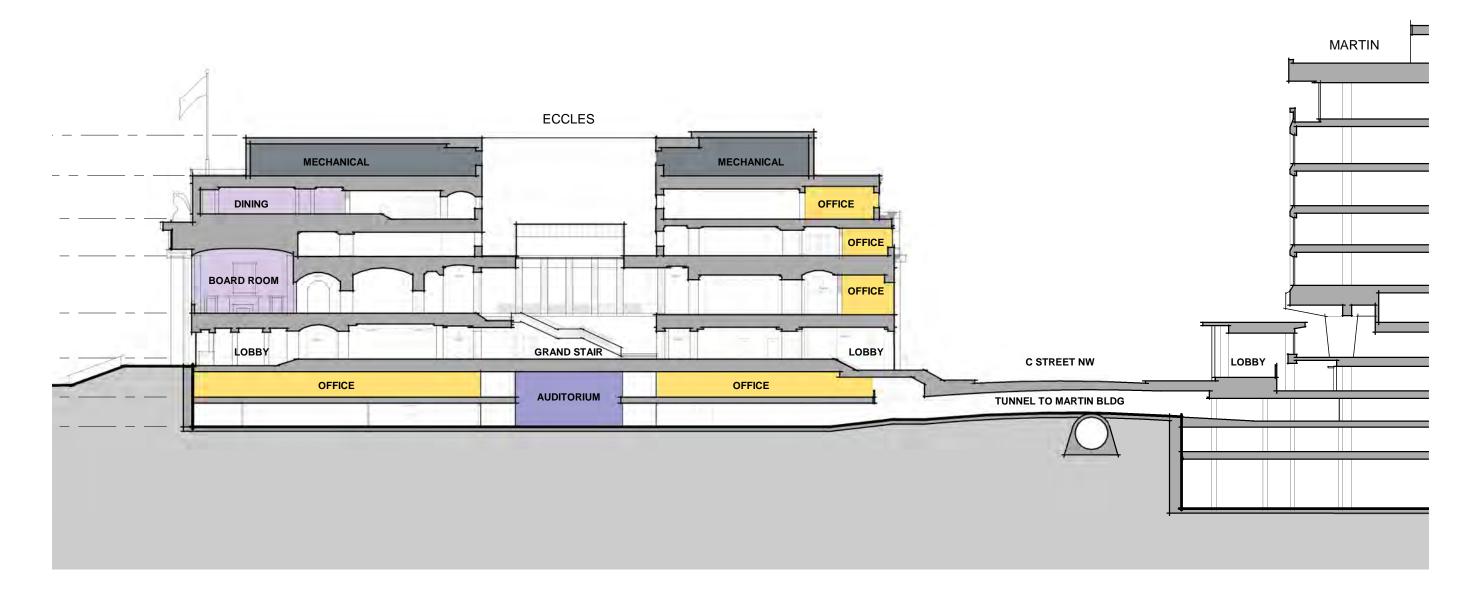




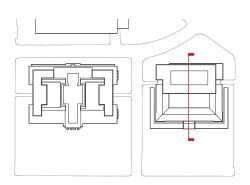
LONGITUDINAL SECTION

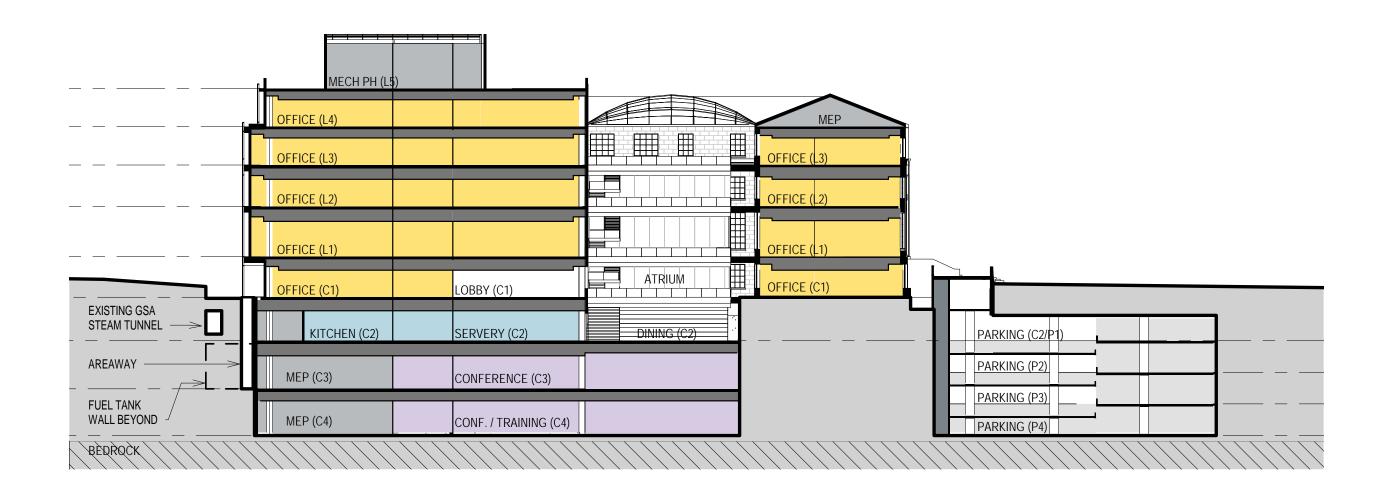
JANUARY 16, 2020 ECCLES / FRB-EAST DESIGN | CFA MEETING FORTUS | BOARD OF GOVERNORS - THE FEDERAL RESERVE SYSTEM





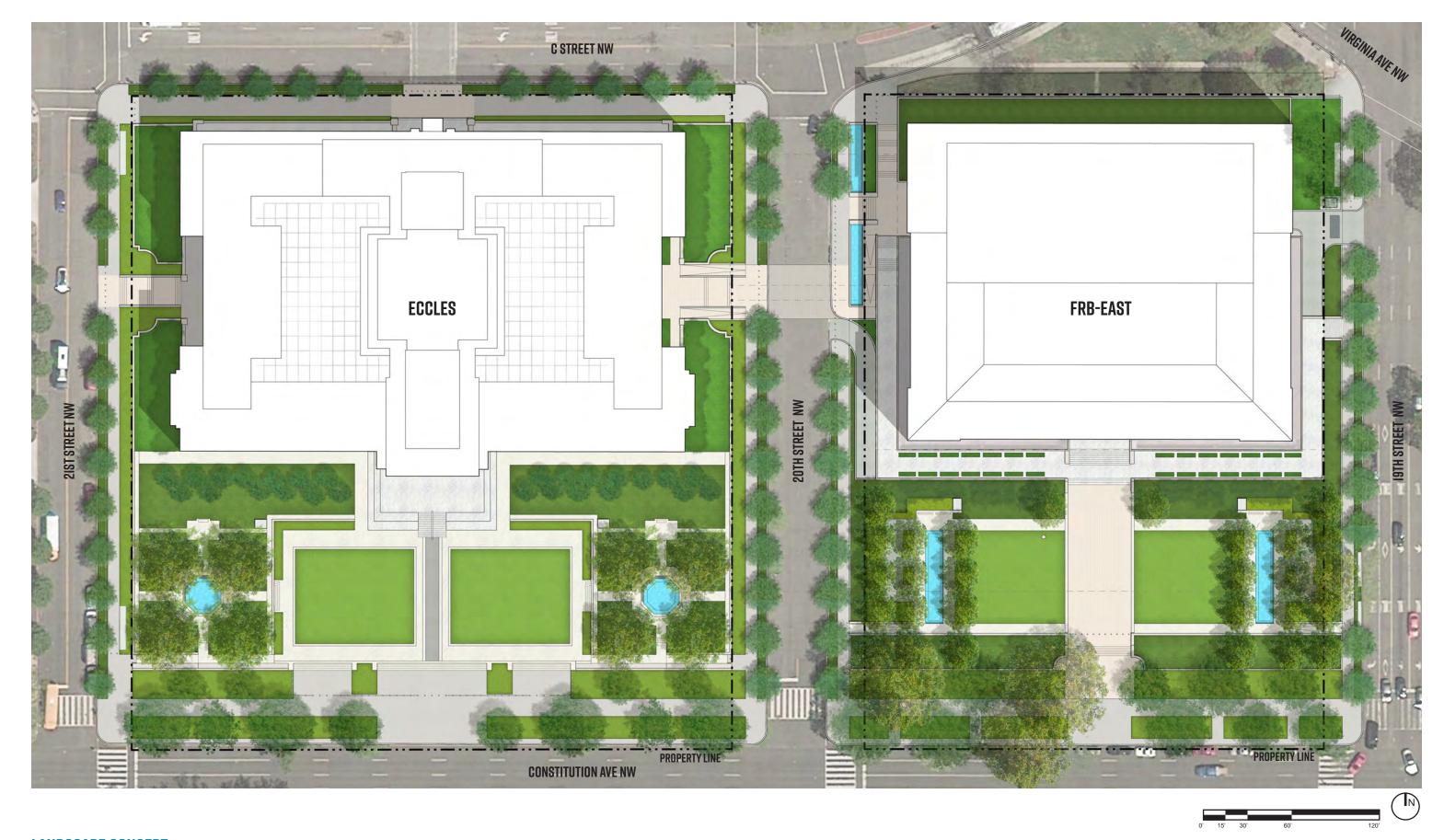




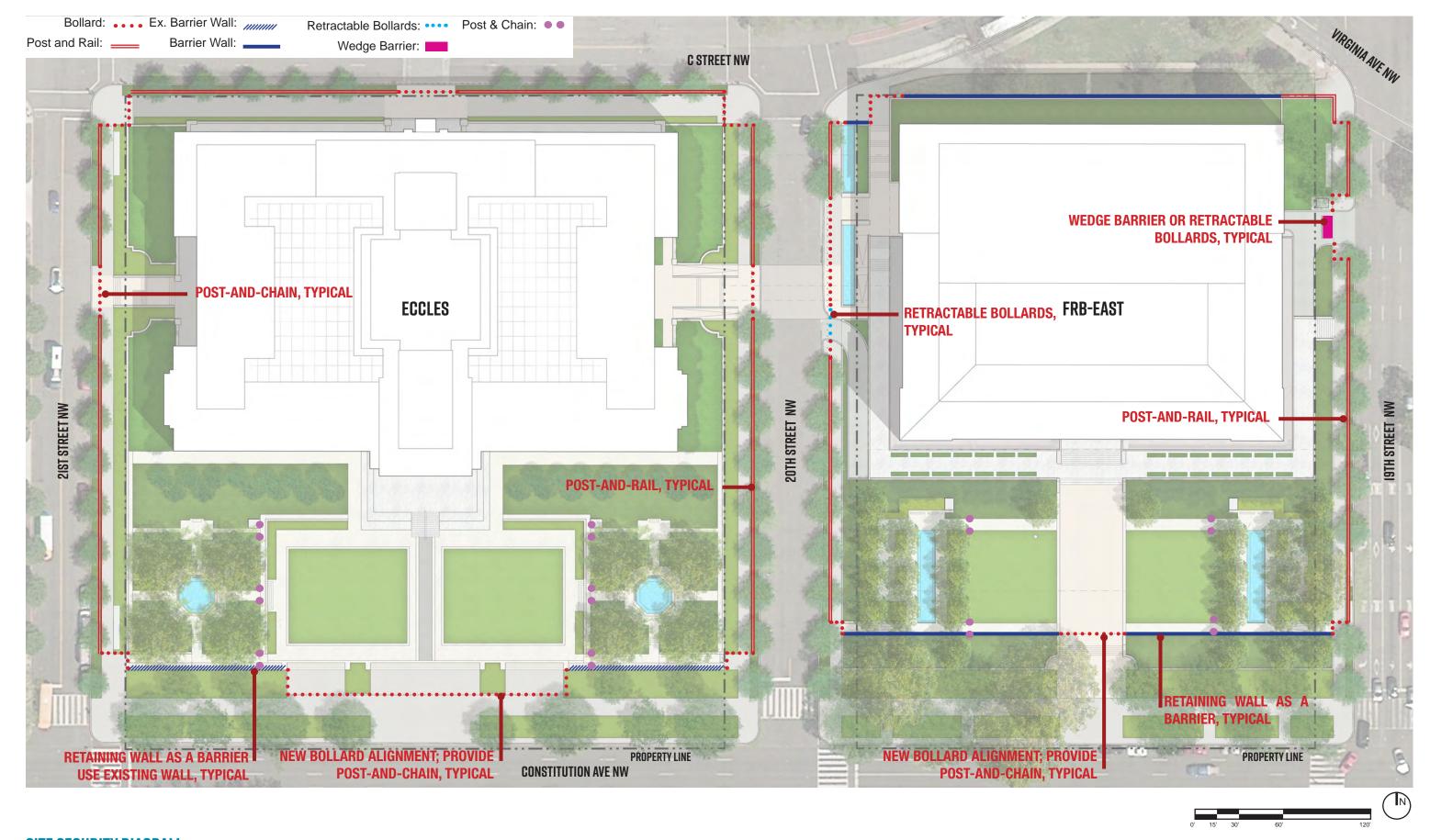


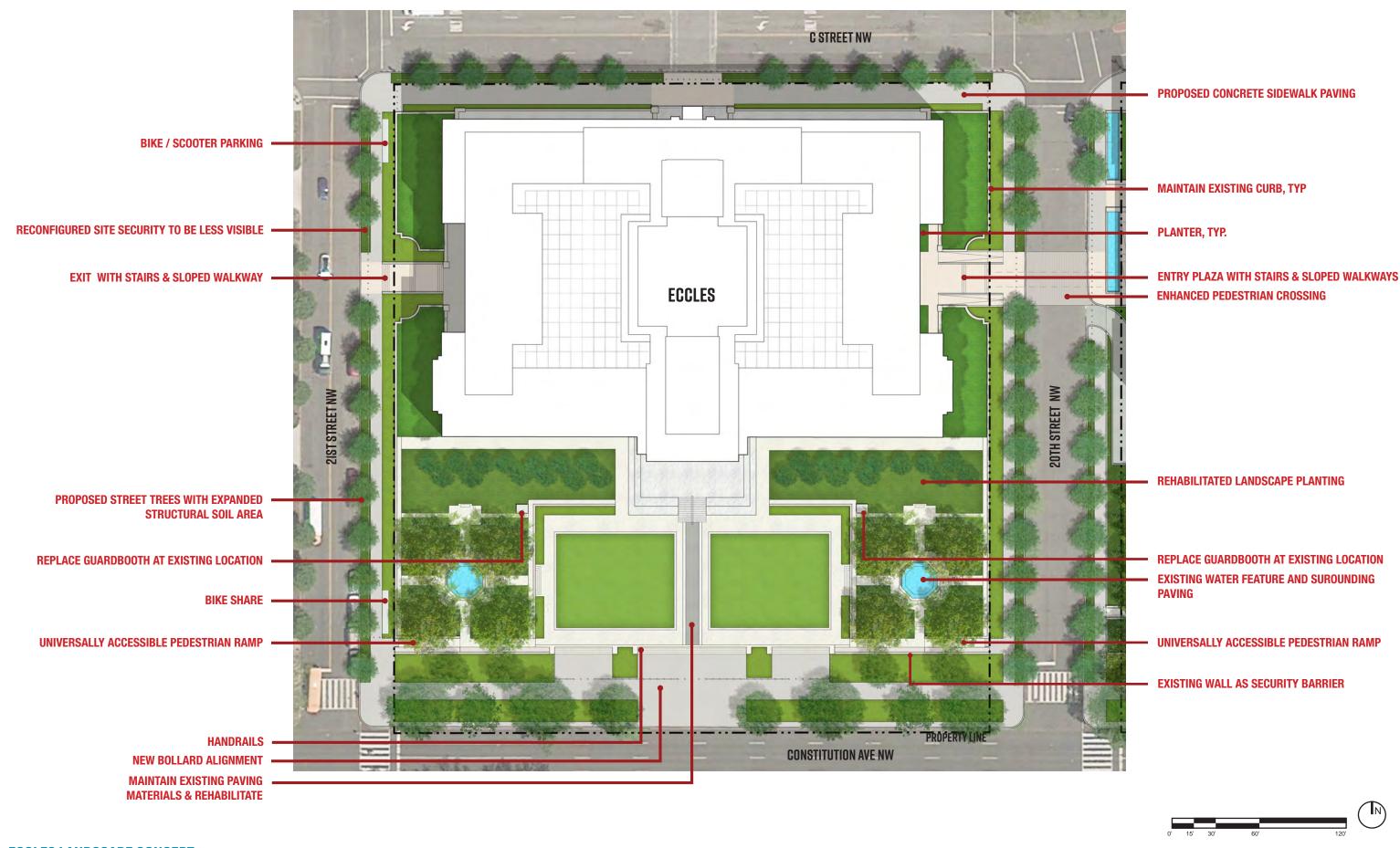


LANDSCAPE DESIGN




ECCLES / FRB-EAST DESIGN | CFA MEETING





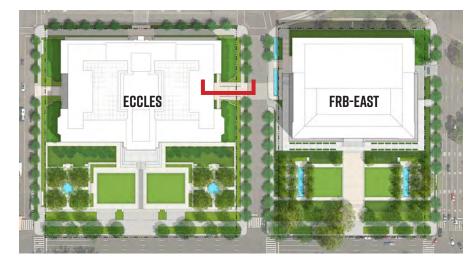
ECCLES LANDSCAPE CONCEPT



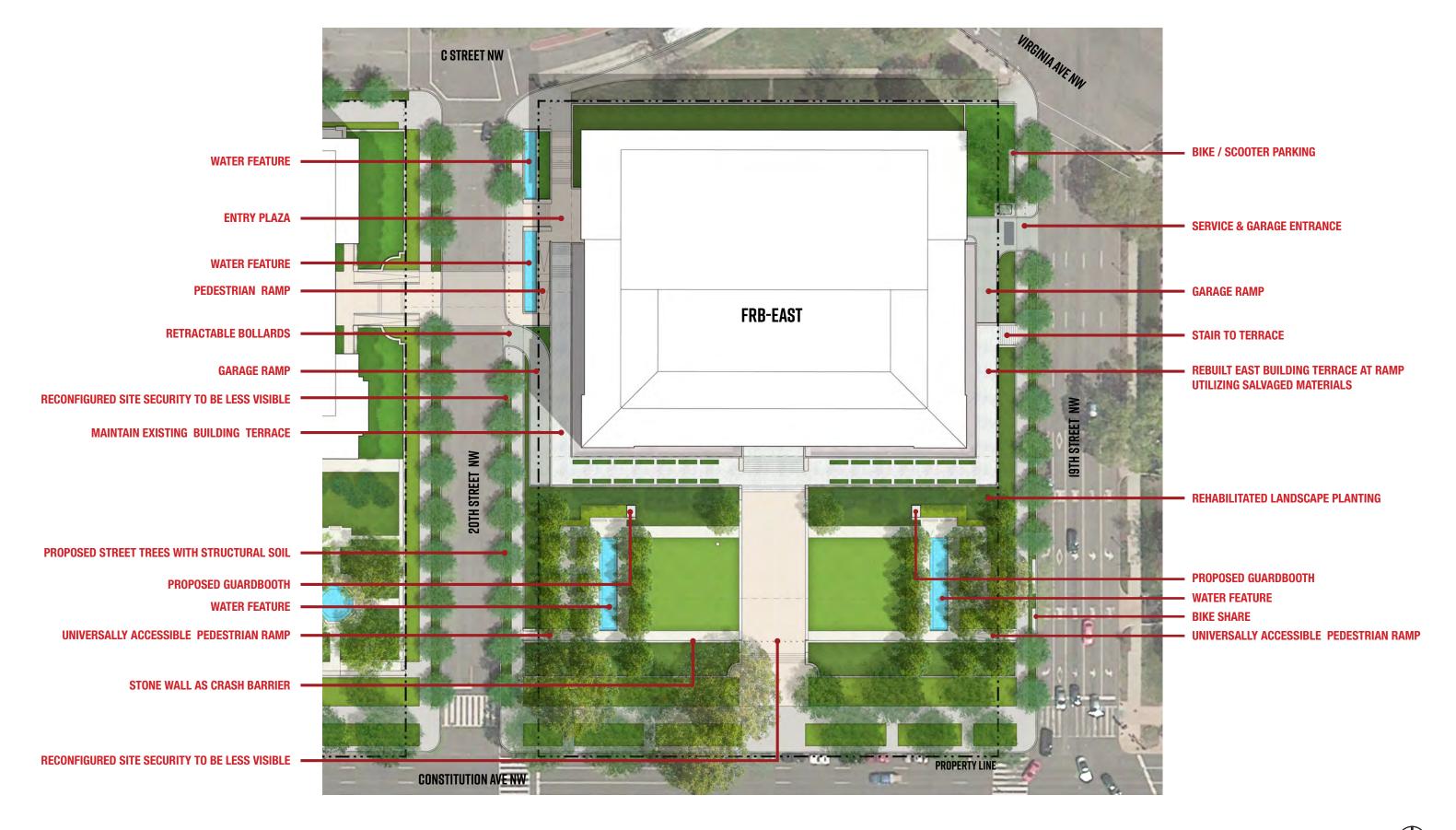









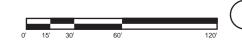






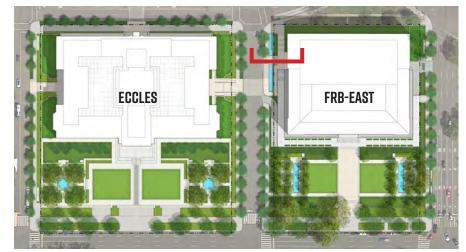












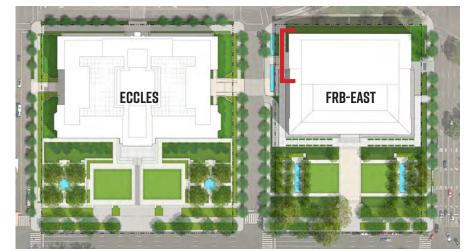




JANUARY 16, 2020



ECCLES / FRB-EAST DESIGN | CFA MEETING







JANUARY 16, 2020

POST-AND-CHAIN APPROACH

POST-AND-RAIL PRECEDENT



